STATE OF CALIFORNIA THE RESOURCES AGENCY DEPARTMENT OF WATER RESOURCES SOUTHERN DISTRICT

in the WEST COAST BASIN Los Angeles County

July 1, 2007 - June 30, 2008



September 2008

Arnold Schwarzenegger
Governor
State of California

Mike Chrisman Secretary for Resources The Resources Agency Lester A. Snow
Director
Department of Water Resources

STATE OF CALIFORNIA THE RESOURCES AGENCY DEPARTMENT OF WATER RESOURCES SOUTHERN DISTRICT

WATERMASTER SERVICE

in the WEST COAST BASIN Los Angeles County

July 1, 2007 - June 30, 2008

Copies of this report are available at the cost of production. Send requests to:

State of California
DEPARTMENT OF WATER RESOURCES
770 Fairmont Avenue, Suite 102
Glendale, CA 91203-1035

This Report is available online at: www.sd.water.ca.gov

September 2008

Arnold Schwarzenegger
Governor
State of California

Mike Chrisman Secretary for Resources The Resources Agency Lester A. Snow
Director
Department of Water Resources

FOREWORD

The Department of Water Resources, as Watermaster, is pleased to submit this report on water supply conditions in the West Coast Basin during the 2007-2008 fiscal year. The report is prepared annually in accordance with the provisions of the Los Angeles County Superior Court Judgment in the West Coast Basin. The Judgment, together with Part 4, Division 2, of the California Water Code, authorizes this publication and the Department's administration of the Watermaster Service Area.

In the West Coast Basin, the Parties' allowable extraction for 2007-2008 was 76,760 acre-feet, of which 37,883 acre-feet of Adjudicated Rights was extracted and 12,283 acre-feet was kept as carryover.

This report includes information not only on groundwater extractions but also on the use of imported water and recycled water, the recharge operations, the administration of the water exchange pool, and the finances of the Watermaster Service.

The Watermaster appreciates the assistance and support received from the many public and private organizations and individuals whose contributions were essential to this report.

The success of Watermaster Service is dependent on continued cooperation and communication between the Watermaster and the water users.

Mark Stuart, Chief Southern District and Watermaster

CONTENTS

FOR	EWORD	iii
ORG	ANIZATION, DEPARTMENT OF WATER RESOURCES	vii
l.	INTRODUCTION	1
II.	SUMMARY OF WATER CONDITIONS AND OPERATIONS	3
III.	DETAILS OF WATER USE AND OPERATIONS	13
	APPENDICES	
Α	Continuing History of Watermaster Service and Administration of the Judgment	22
B C D	Adjudicated Rights of West Coast Basin Parties Groundwater Extractions Change in Well Status	43 51
	TABLES	
1. 2. 3. 4. 5. 6. 7. 8. 9. 10. 11.	Overextractions Adjudicated Rights Accounting, 2007-2008 Income and Expenditures Replenishment Operations Barrier Operations Exchange Pool Extractions by Nonparties and Parties with Zero Adjudicated Rights Water Replenishment District In-lieu Program Imported Water and Recycled Water Gross Water Use Approved Budget Apportionment of Parties' Share of Budget	
13.	Transfers of Adjudicated Rights	

FIGURES

1	West Coast Basin	2
2	Monthly Basin Rainfall and Water Demand	
3	Location of Precipitation Stations and Barrier Project Wells	16
4	Pattern of Groundwater Production for 2007 – 2008	18
5	Lines of Equal Water Level Elevation, Silverado Aquifer, Fall 2007	21
6	Lines of Equal Water Level Elevation, Silverado Aquifer, Spring 2008	22
7	Areas of Water Level Change, Spring 2007 to Spring 2008	23
8	Fluctuations of Water Level Elevations at Wells in Upper Pleistocene and	
	Holocene Aquifers	27
9	Fluctuations of Water Level Elevations at Wells in the Silverado Aquifer	28
10	Fluctuations of Water Level Elevations at Wells in the Merged Phases of	
	Silverado and Lynwood Aquifers	29
11A	Chloride Content in Silverado Aquifer (South), September 2007	30
11B	Chloride Content in Silverado Aquifer (North), September 2007	31
12	State Well Number System	41
13	Historical Groundwater Extractions and Total Water Use	
	in the West Coast Basin	41

PLATES (Bound at back of report)

3 Active Wells in West Coast Basin

^{*} Note Plates 1 and 2 have been removed.

STATE OF CALIFORNIA Arnold Schwarzenegger, Governor

THE RESOURCES AGENCY Mike Chrisman, Secretary for Resources

DEPARTMENT OF WATER RESOURCES Lester A. Snow, Director

Susan Sims

Acting, Chief Deputy Director

Kasay Schimka

Asst. Director Legislative Affairs	Chief Counsel	Asst. Director Public Affairs
Timothy Haines Deputy Director	David Gutierrez Acting, Deputy Director	James E. Libonati Deputy Director
Gerald E. Johns Deputy Director	Mark W. Cowin Deputy Director	Ralph Torres Deputy Director

David Sandino

Kamyar Guivetchi

Chief, Division of Planning and Local Assistance

Mark Stuart

Chief, Southern District and Watermaster

Bob Pierotti

Chief, Resources Assessment Branch and Deputy Watermaster

This report was prepared by

Milan Cernosek, P. E	Senior Engineer, Water Resources and Deputy Watermaster
	With assistance from

Ruben M. Martinez	Water Resources Technician II
Diane Sanchez	W.R. Engineering Associate (Spec.)
Bettye Whiteside	Staff Services Analyst

Susan Sime

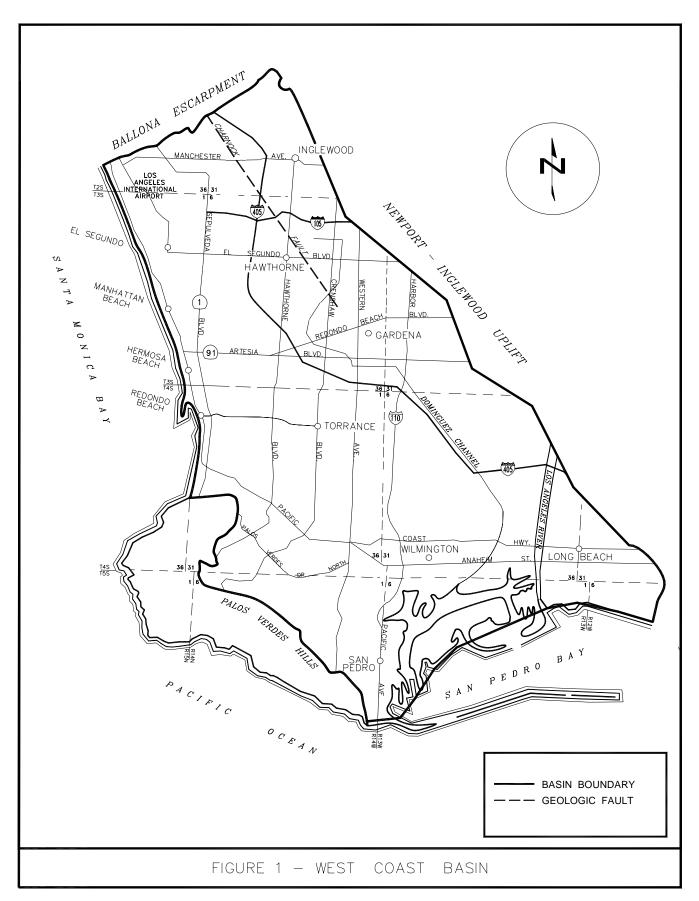
I. INTRODUCTION

The West Coast Basin underlies 160 square miles in the southwestern part of the Los Angeles Coastal Plain in Los Angeles County (Figure 1). The Basin is bounded on the west by Santa Monica Bay, on the north by the Ballona Escarpment, on the east by the Newport-Inglewood Uplift, and on the south by San Pedro Bay and the Palos Verdes Hills. Twenty incorporated cities and several unincorporated areas overlie the Basin. A substantial portion of the water needed by the residents and industries in the area overlying the Basin is pumped directly from the groundwater in storage.

In 1945, when intrusion of sea water caused by declining water levels threatened the quality of the groundwater supply, legal action was begun to halt the overdraft and prevent further damage to the Basin. In 1955, the Superior Court of Los Angeles County appointed the Department of Water Resource as the Watermaster to administer an Interim Agreement, and in 1961, the Court retained the Department as the Watermaster of the Final West Coast Basin Judgment.

The Watermaster assists the Court administer and enforce the provisions of the Judgment. Among other duties, the Watermaster monitors groundwater levels and extractions and reports all significant water-related events in the Basin to the Court and to the parties to the Judgment. The activities of the Watermaster are key components for the effective management of the groundwater Basin.

This report summarizes the activities of the Watermaster, the conditions of the groundwater supply, and the quantities of water used and replenished; it also includes a financial report for the 2007-2008 fiscal year. There are three parts to the report: (1) Introduction, (2) Summary of Water Conditions and Operations, and (3) Details of Water Use and Operations, which contains the figures and tables on water supply, water use, water replenishment, and administration costs. Appendix A contains the continuing history of Watermaster Service operations and the duties and functions of the Watermaster. Appendix B contains adjudicated rights of the parties. Appendix C contains groundwater extractions. Appendix D contains changes in well status.



II. SUMMARY OF WATER CONDITIONS AND OPERATIONS

All information is for fiscal year 2007-2008 except where noted.

Precipitation

The mean precipitation over the West Coast Basin was 11.09 inches, which is 87 percent of the long-term mean of 12.73 inches.

Groundwater Level Elevations

Groundwater level elevations were generally higher along the West Coast Basin Barrier and throughout the basin in spring 2008 than in spring 2007. The groundwater level elevations dropped in the area north from the city of Torrance and south from the city of Hawthorne. (See Figure 7).

Water Quality

Values of Concentrations, in mg/L

<u>Constituent</u>	<u>Groundwater</u>	Colorado River Water at <u>Lake Mathews</u>	State Water Project Water at Castaic Lake
Chloride	118	98	67
Sulfate	36	265	44
Hardness (as CaCO3)	250	310	113
TDS	517	661	266

Wells

There are 70 active extraction wells, 48 inactive extraction wells, 247 injection wells, and 526 observation wells.

Spreading Operations

Los Angeles County Department of Public Works spread 92,839 acre-feet in the Montebello Forebay. The amount of water spread this year was 14 percent less than the amount spread in 2006-2007. Due to water shortages in the State and region, MWD discontinued the delivery of groundwater replenishment water.

Extractions

Parties extracted 37,883.19 acre-feet of Adjudicated Rights.

Overextractions

Four parties had a combined total overextraction of 291.69 acre-feet. (Table 1).

Imported Water

Parties and one nonparty (California-American Water Company) imported 199,070 acre-feet. California-American Water Company, a nonparty, pumped and imported 2,377.74 acre-feet of water from Central Basin and imported 1,725.30 acre-feet from West Basin MWD.

Exported Water

Golden State Water Company exported groundwater to portions of its service area in the Palos Verdes Hills.

In-lieu Replenishment

There was no In-Lieu program within this fiscal year. (See Table 8)

Water Use

The total amount of water (including recycled) used in the area overlying the basin was 4.3 percent less than the amount used in 2006-2007.

Water Rights

There were no requests for exchange pool water.

There were 10 water right leases totaling 8,132.90 acre-feet.

There were no permanent transfers of water right ownership. Western Water Service Company has zero Adjudicated Rights, but it remains a party for the duration of its long-term lease agreement with Chevron USA Inc., which expires on June 30, 2013.

One party (Myron Z. Chlavin and Nettie Desser Trust and JHD Properties, LLC) that has zero Adjudicated Rights extracted 1.32 acre-feet.

Oil Recovery and Basin Cleanup

Chevron USA Inc. operated an oil recovery and basin cleanup program at its El Segundo refinery.

Mobil Oil Corporation (Oil Recovery) pumped 202.75 acre-feet this year as part of a hydrocarbon clean-up program.

California Water Service Company (Dominguez) pumped 617.74 acre-feet this year from its West Basin Desalter Project (Brewer Desalter) well.

Watermaster Income, Expenditures, and Budget

Watermaster income was \$211,635 and expenditures were \$222,076. (Table 3)

The tentative budget of \$250,000 was mailed on May 17, 2007, and it became final on June 1, 2007. (Table 11)

Summary of pertinent data for Fiscal Years 2006-2007 and 2007-2008

Item	Fiscal year 2006-2007	Fiscal year 2007-2008
Active pumpers Active nonparties Adjudicated Rights, in acre-feet Watermaster expenses, total Watermaster expenses, per Adjudicated Right Rainfall, in inches Injection at barrier projects, in acre-feet (including	24 0 64,468.25 \$296,536 \$4.60 2.59 23,398	25 0 64,468.25 \$222,076 \$3.44 11.09 20,404
recycled water) Extractions, in acre-feet* Imports, in acre-feet* Recycled water, in acre-feet Exports, in acre-feet Total water use (by parties), in acre-feet	36,939.05 208,411 29,250 0 274,600	38,703.68 191,922 32,209 0 262,835

^{*} Includes water pumped for oil recovery production by Mobil Oil Corporation and Desalter production by California Water Service Company (Dominguez).

^{**} Includes barrier imports by Los Angeles County Department of Public Works.

Tables 1 and 2 summarize and Figure 2 illustrates the Basin's operations for fiscal year 2007-2008. The details of operations and the remaining tables and figures are given in the next section.

TABLE 1. OVEREXTRACTIONS*

In acre-feet

	(4)	(0)	(0)	(4)	(5)
	(1)	(2)	(3)	(4)	(5)
Party	Adjudicated	Allowable	Amount	Overextraction	Allowable
,	Right	Extraction*	Pumped	(3) - (2)	Overextraction **
	rtigitt	Extraotion	Тапроа	(0) (2)	Ovoroxitaotion
Chandler Palos Verdes	294.20	257.93	320.28	62.35 ***	29.42
Sand and Gravel Co.	201.20	207.00	020.20	02.00	20.12
Sand and Graver Co.					
Pacific Crest Cemetery Co.	39.40	71.74	73.26	1.52	3.94
Tesoro Refining and	3,432.00	5,116.39	5,317.69	201.30	343.20
9	3,432.00	5,110.59	5,517.09	201.30	343.20
Marketing Co.					
Vukelich, Mike, Jr.	10.00	18.32	44.84	26.52 ***	2.00
Total				291.69	
. 516.					

^{*} See Table 2 for derivation.

^{**} Computed as 2 acre-feet or 10 percent of Adjudicated Right, whichever is greater Including carryover provisions.

^{***} Violation of Judgment. Party will be required to eliminate overextractions by leasing water, buying from the Exchange Pool, reducing pumpage, or purchasing imported water.

West Coast Basin

TABLE 2. ADJUDICATED RIGHT ACCOUNTING, 2007-2008 (acre-feet)

	Adjudicated	Drought	Normal		Carryover									
	Right	Carryover	Carryover	Sales *	from	Leas	ses *	Allow able	Amount			Allow able C	arryover into	2008-2009
Party	July 1, 2007	July 1, 2007	July 1, 2007	2007-08	2006-07	With Flex	Without Flex	Extraction	Pumped	In-Lieu	Balance	Drought	Normal	Total
A B C Nursery, Inc	24.10		4.82		4.82			28.92	24.46		4.46		4.46	4.46
Allied-Signal, Inc (Torrance)	22.50		4.50		4.50			27.00	0.00		27.00		4.50	4.50
Asahi Fancy Koi, Inc	2.00	32.20			34.20			36.20	0.00		36.20	32.20	2.00	34.20
Atlantic Richfield Co	5,309.00		1,061.80		1,061.80			6,370.80	1,727.28		4,643.52		1,061.80	1,061.80
Automation Industries, Inc	0.70	3.40	2.00		5.40			6.10	0.00		6.10	3.40	2.00	5.40
Black, Dana	11.80		2.36		2.36			14.16	0.00		14.16		2.36	2.36
CBS, Inc.	9.50		2.00		2.00			11.50	0.00		11.50		2.00	2.00
California Water Service Co	4,070.00		794.00		794.00	-100.00	-570.00	4,194.00	898.67		3,295.33		794.00	794.00
California Water Service Co (Dominguez)	10,417.45		2,083.49		2,083.49			12,500.94	6,230.36		6,270.58		2,083.49	2,083.49
California Water Service Co/ Haw thorne Lease	0.00		376.40		376.40	1,882.00		2,258.40	110.04		2,148.36		376.40	376.40
Carson-Harbor Village Mobile Home Park	8.20		2.00		2.00			10.20	0.00		10.20		2.00	2.00
Carson-Madrona Co	104.00		20.80		20.80			124.80	0.00		124.80		20.80	20.80
Century Builders	4.70		2.00		2.00			6.70	0.00		6.70		2.00	2.00
Chandler Palos Verdes Sand & Gravel Co	294.20		-36.27		-36.27			257.93	320.28		-62.35		-62.35	-62.35
Chevron USA, Inc	4,601.30		140.00		140.00	-3,901.30		840.00	0.00		840.00		140.00	140.00
Coastline Church of Christ	0.70	3.40	2.00		5.40			6.10	0.00		6.10	3.40	2.00	5.40
Conocophillips Co.	6,170.00	787.78	1,234.00		2,021.78			8,191.78	1,722.96		6,468.82	787.78	1,234.00	2,021.78
Curtis, Ow en W	0.36	2.72			4.72			5.08	0.00		5.08	2.72	2.00	4.72
Delaney, Golda, Estate of	4.10	10.20	2.00		12.20			16.30	0.00		16.30	10.20	2.00	12.20
El Segundo, City of	953.00		190.60		190.60			1,143.60	0.00		1,143.60		190.60	190.60
Engelsma, Susan Trust	12.10		2.00		2.00	-12.10		2.00	0.00		2.00		2.00	2.00
Evergreen America Corp.	5.40		2.00		2.00			7.40	0.00		7.40		2.00	2.00
Fujimoto, Samuel R + Steven T + Jon K	20.00	12.28	4.00		16.28			36.28	6.55		29.73	12.28	4.00	16.28
Gillingham, Florence R, et al	2.40		2.00		2.00			4.40	0.00		4.40		2.00	2.00
Golden State Water Company	7,502.24	3.39	2,230.71		2,234.10	3,933.30		13,669.64	11,638.10		2,031.54	3.39	2,028.15	2,031.54
Haw thorne, City of	1,882.00		0.00		0.00	-1,882.00		0.00	0.00		0.00		0.00	0.00
Hillside Memorial Park	92.30		18.46		18.46			110.76	90.61		20.15		18.46	18.46
Hollyw ood Park Land Company, LLC	282.00		0.00		0.00	-282.00		0.00	0.00		0.00		0.00	0.00
Honold, Kristin Brandsma	11.80		2.36		2.36			14.16	0.00		14.16		2.36	2.36
Hughes Aircraft Co	0.00		0.00		0.00			0.00	0.00		0.00		0.00	0.00
Inglew ood, City of	4,449.89		907.25		907.25			5,357.14	3,751.00		1,606.14		889.98	889.98
Inglew ood Park Cemetery	0.00		2.00		2.00			2.00	0.00		2.00		2.00	2.00
Kinder Morgan Liquids Terminals, LLC	167.00		33.40		33.40			200.40	0.00		200.40		33.40	33.40
Leuzinger, Emma L, Estate of	1.40	4.50			6.50			7.90	0.00		7.90	4.50	2.00	6.50
Lomita, City of Water System	1,352.00		270.40		270.40			1,622.40	0.00		1,622.40		270.40	270.40

TABLE 2. ADJUDICATED RIGHT ACCOUNTING, 2007-2008 (acre-feet)

	Adjudicated Right	Drought Carryover	Normal Carryover	Sales *	Carryover from	ا م	ses *	Allow able	Amount			Allow able C	arryover into	2008-2009
Party	1 -	July 1, 2007	,	2007-08	2006-07		Without Flex	Extraction	Pumped	In-Lieu	Balance	Drought	Normal	Total
Long Beach, City of	0.70	July 1, 2001	2.00		2.00			2.70	0.00		2.70		2.00	2.00
Lopes, Frank	3.70	9.40	2.00		11.40			15.10	0.00		15.10	9.40	2.00	11.40
Los Angeles, City of	1,503.00		0.00		0.00			1,503.00	0.00		1,503.00		300.60	300.60
Los Angeles County Recreation Facilities	363.70		72.74		72.74			436.44	189.37		247.07		72.74	72.74
Los Angeles County Sanitation District 2	102.00		31.73		31.73	100.00		233.73	176.45		57.28		40.40	40.40
Loyola Marymount University	48.10		9.62		9.62			57.72	0.00		57.72		9.62	9.62
Manhattan Beach, City of	1,131.20		17.96		17.96			1,149.16	983.66		165.50		165.50	165.50
Mayflow er Nurseries	0.00		1.95		1.95			1.95	0.00		1.95		1.95	1.95
McDonnell Douglas Corp	1.70		2.00		2.00			3.70	0.00		3.70		2.00	2.00
Mobil Oil Corp	2,596.40	30.43	519.28		549.71			3,146.11	1,078.09		2,068.02	30.43	519.28	549.71
Mori, Roy H and Kenji	3.60	9.20	2.00		11.20			14.80	0.00		14.80	9.20	2.00	11.20
Myron Z. Chlavin & Nettie Desser Trust & JHD Pr.	0.00		2.42		2.42	12.10		14.52	1.32		13.20		2.42	2.42
Northrop Corp	38.15		7.63		7.63			45.78	0.00		45.78		7.63	7.63
Nozaki, Sumikichi	7.00		2.00		2.00			9.00	0.00		9.00		2.00	2.00
Pacific Crest Cemetery Co	39.40		-37.66		-37.66		70.00	71.74	73.26		-1.52		-1.52	-1.52
Palos Verdes Begonia Farm	0.00	7.40	0.00		7.40			7.40	0.00		7.40	7.40	0.00	7.40
Rehor, Josephine P	2.20		2.00		2.00			4.20	0.00		4.20		2.00	2.00
Rhodia, Inc	521.00		104.20		104.20			625.20	139.26		485.94		104.20	104.20
Rolling Hills Vista	0.00		2.00		2.00			2.00	0.00		2.00		2.00	2.00
Roman Catholic Archbishop of Los Angeles	72.30		-65.63		-65.63	366.00		372.67	283.41		89.26		87.66	87.66
Shell Oil Co	1,019.50	0.08	2.00		2.08	-1,019.50		2.08	0.00		2.08	0.08	2.00	2.08
Southern California Edison Co	57.10	6.22	11.42		17.64			74.74	32.38		42.36	6.22	11.42	17.64
Tesoro Refining and Marketing Company	3,432.00		164.89		164.89	1,019.50	500.00	5,116.39	5,317.69		-201.30		-201.30	-201.30
Torrance, City of	5,638.86		1,061.77		1,061.77	-366.00		6,334.63	3,043.15		3,291.48		1,054.57	1,054.57
Vukelich, Mike Jr.	10.00		8.32		8.32			18.32	44.84		-26.52		-26.52	-26.52
Watson Land Co	80.20		16.04		16.04			96.24	0.00		96.24		16.04	16.04
Watt Industrial Properties	0.10	1.00	2.00		3.00			3.10	0.00		3.10	1.00	2.00	3.00
Western Water Service Co	0.00		50.00		50.00	250.00		300.00	0.00		300.00		50.00	50.00 a/
Wiseburn School District	8.20		2.00		2.00			10.20	0.00		10.20		2.00	2.00
Zeigler, Maxw ell T	0.00		2.00		2.00			2.00	0.00		2.00		2.00	2.00
West Coast Basin Total	64,468.25	923.60	11,367.76	0.00	12,291.36	0.00	0.00	76,759.61	37,883.19	0.00	38,876.42	923.60	11,359.50	12,283.10

^{*} See Table 13 and Appendix B for information concerning leases, transfer of water right entitlements or prior ownership.

a/ Effective 2005 F.Y. Western Water Service Co. is party with zero Adjudicated rights for the duration of long term lease agreement with Chevron (ends June 30, 2013).

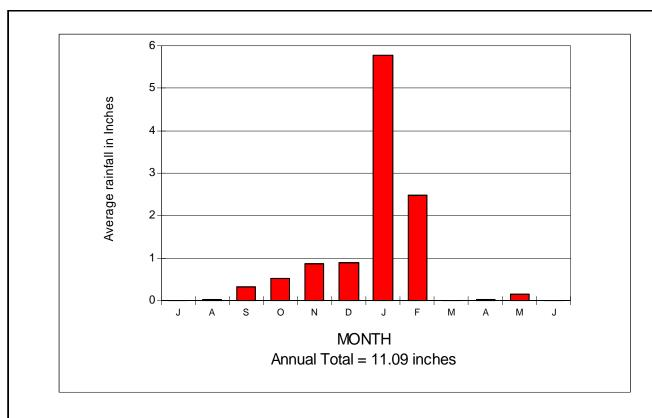
TABLE 2. ADJUDICATED RIGHT ACCOUNTING, 2007-2008 (acre-feet)

	Adjudicated	Drought	Normal		Carryover										
	Right	Carryover	Carryover	Sales *	from	Leas	ses *	Allow able	Amount			Allow able C	arryover into	2008-2009 כ	
Party	July 1, 2007	July 1, 2007	July 1, 2007	2007-08	2006-07	With Flex	Without Flex	Extraction	Pumped	In-Lieu	Balance	Drought	Normal	Total	
Nonparties															
Carson Auto, Inc									0						
Exempt															
Atlantic Richfield Co (Oil Recovery)									0						
California Water Service Co (Brew er Desalter)									617.74						
Mobil Oil Corp (Oil Recovery)									202.75						
Water Replenishment District (Goldsw orthy Desalter)									0.00						
								Total Pumped	38,703.68						

TABLE 3. INCOME AND EXPENDITURES

<u>Income</u>	<u>Parties</u>
From 2007-2008 billing	257,000
Balance from 2006-2007	-46,826
From budget penalties	1,461
Total income	\$211,635
Expenditures	
Budget and Billing	1,171
Annual Report	46,918
Production and Posting	12,907
Basic Data (lease, Parties)	41,505
Meter Testing, Inspection, and Investigation	8,641
Engineering Assistance	96,045
Exchange Pool	250
Conjuctive Use	603
Equipment and Maintenance	207
Training	1,582
Water Level Measurement and Calculations	12,247
Attorney General	0
Total Expenditures	\$222,076
Balance	-\$10,441

^{*} Carryover or deficit to parties in 2008-2009 fiscal year, subject to delayed charges or credits. This deficit is due to a large negative balance carry-over from 2007 fiscal year.



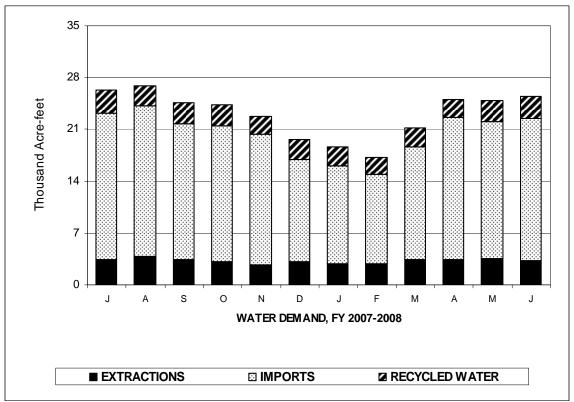


Figure 2 - MONTHLY BASIN RAINFALL AND WATER DEMAND

III. DETAILS OF WATER USE AND OPERATIONS

Basin water use and operations are reported in the following tables and figures:

Operations

Table 4 - Replenishment Operations (p. 15)

Table 5 - Barrier Operations (p. 15)

Precipitation

Figure 3 - Location of Precipitation Stations and Barrier

Project Wells (p. 16)

Exchange Pool

Table 6 - Exchange Pool (p. 17)

Water Use

Table 7 - Extractions by Nonparties and Parties with Zero

Adjudicated Rights (p. 17)

Table 8 - Water Replenishment District In-Lieu Program (p. 17)

Figure 4 - Pattern of Groundwater Production for 2007-2008 (p. 18)

Table 9 - Imported Water and Recycled Water (p. 19)

Table 10 - Gross Water Use (p. 20)

Groundwater

Figure 5 - Lines of Equal Water Level Elevation, Silverado Aquifer,

Fall 2007 (p. 21)

Figure 6 - Lines of Equal Water Level Elevation, Silverado Aquifer,

Spring 2008 (p. 22)

Figure 7 - Areas of Water Level Change, Spring 2007 to Spring 2008 (p. 23)

Figure 8 -Fluctuations of Water Level Elevations at Wells in Upper Pleistocene and Holocene Aquifers (p. 27) Figure 9 -Fluctuations of Water Level Elevations at Wells in the Silverado Aquifer (p. 28) Figure 10 -Fluctuations of Water Level Elevations at Wells in the Merged Phases of Silverado and Lynwood Aquifers (p. 29) Figure 11A -Chloride Content in Silverado Aquifer (South), September 2007 (p. 30) Figure 11B -Chloride Content in Silverado Aquifer (North), September 2007 (p. 31) Plate 3 -Active Wells in West Coast Basin Budget

Table 11 – Approved Budget (p. 24)

Table 12 -Apportionment of Parties' Share of Budget (p. 25)

Water Rights

Table 13 -Transfers of Adjudicated Rights (p. 26)

Meter Testing Program

Watermaster schedules all meters to be tested every two years. This year, Watermaster visited 10 parties and performed 29 meter tests. The registration accuracies of 2 meters exceeded the required limits of plus or minus 5 percent. One meter was 13 percent slow, and one meter was 18 percent fast.

In addition, Watermaster performed 2 field investigations of new and destroyed wells, verified discrepancies between reported extractions and actual water meter readings, and made necessary adjustments to water production reported by parties.

TABLE 4. REPENISHMENT OPERATIONS *

	Quantity in	cre-feet			
Water Source	2006-2007	2007-2008			
Local runoff	10,137	50,389			
Recycled water:					
Whittier Narrows WRP	8,437	6,755			
San Jose WRP	35,581	30,111			
Pomona WRP	2,912	4,074			
MWD water purchased by WRD Water spread by City of Downey, Cerritos, and Lakewood	51,144	0 1,510			
Make-up water from Upper San Gabriel Basin					
Total	108,211	92,839			
* Water spread in the Central Basin provides subsurface recharge to West Coast Basin. Provisional data provided by Los Angeles County Department of Public Works, as to amount actually spread in Montebello Forebay area.					

TABLE 5. BARRIER OPERATIONS*

	West Coast	Dominguez				
Item	Basin Barrier	Gap Barrier				
Quantity injected, in acre-feet						
Imported water	3,793	3,787				
Recycled water	11,129	1,695				
Number of injection wells	153	94				
Number of injection wells constructed	0	0				
during 2008 fiscal year						
Number of observation wells	302	224				
Number of observation wells constructed						
during 2008 fiscal year	0	1				
*Provisional data provided by the Los Angeles County Department of Public Works.						

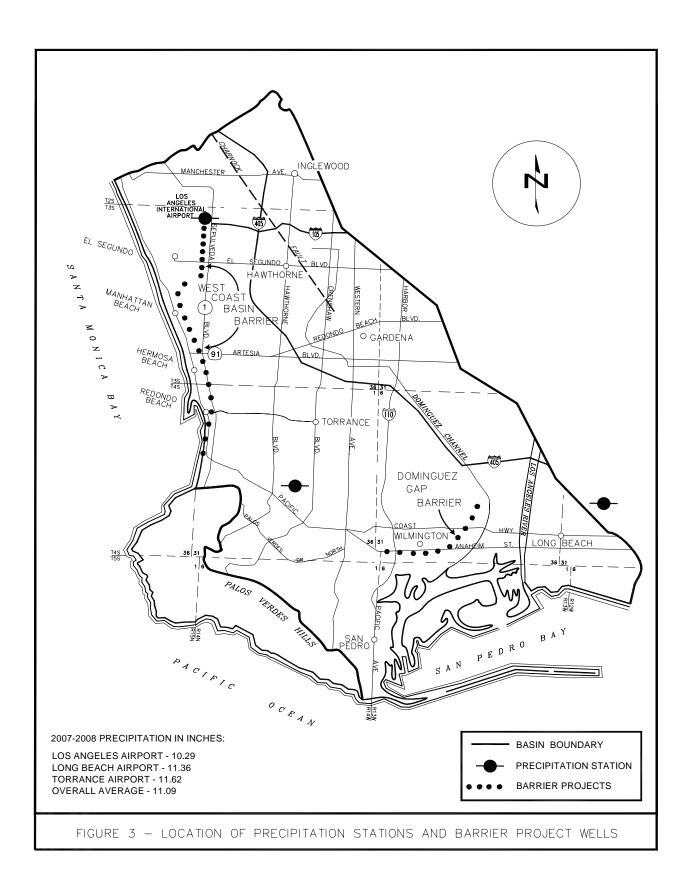


TABLE 6. EXCHANGE POOL

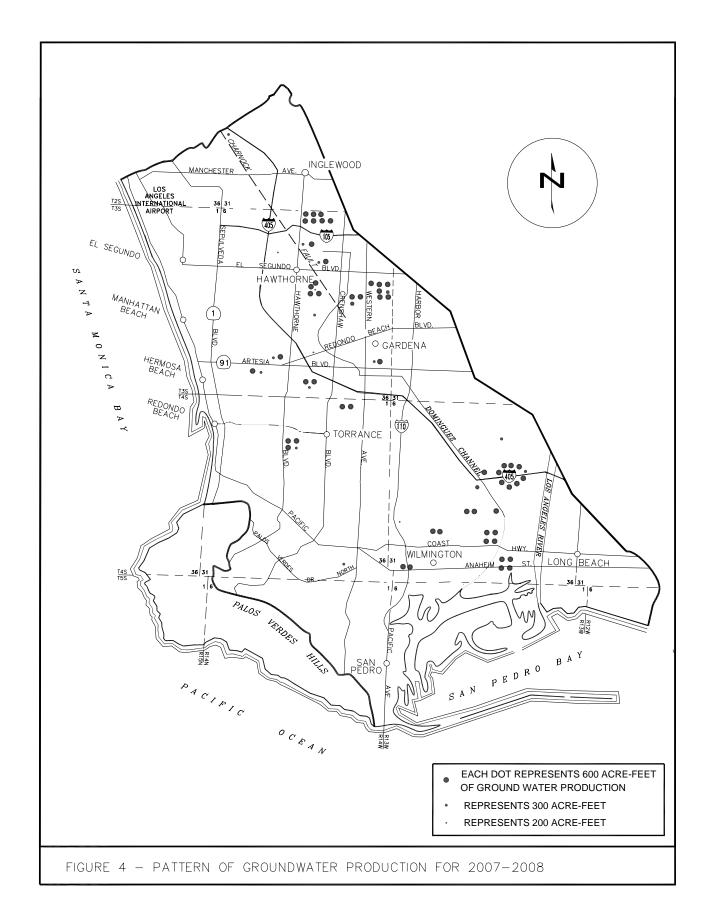
Offers or Requests	Amount in acre-feet				Price per	Charge for Exchange
Party	Offered Released		acre-foot	Water		
There were no reque operation of the Exch	•					

TABLE 7. EXTRACTIONS BY NONPARTIES AND PARTIES WITH ZERO ADJUDICATED RIGHTS

Pumper	State Well Number	Amount Pumped in acre-feet
·		
<u>Nonparties</u>		
Carson Auto, Inc	04S13W15K005S	0.00
Total		0.00
Parties with Zero Adjudicated Rights		
Myron Z. Chlavin and Nettie Desser Trust and JHD properties, LLC	04S13W15Q001S	1.32
Hughes Aircraft Co	04S14W22L002S	0.00
Inglewood Park Cemetery	04S14W27M001S	0.00
Inglewood Park Cemetery	04S14W27N002S	0.00
Inglewood Park Cemetery	04S14W27N003S	0.00
Mayflower Nurseries	04S14W25K006S	0.00
Palos Verdes Begonia Farm	04S14W21N001S	0.00
Rolling Hills Vista	04S14W28J001S	0.00
Zeigler, Maxwell T	04S13W31M001S	0.00
Total		 1.32

TABLE 8. WATER REPLENISHMENT DISTRICT IN-LIEU PROGRAM

Party	In-Lieu Amount Reserved in acre-feet
Not adminis	stered this fiscal year.



		Quantity in acre-feet			
Source of Water	Water Purveyor	2006-2007	2007-2008		
Imported Water					
Colorado River and State Water Project	Long Beach, City of **	37,533	35,315		
Colorado River and	West Basin Municipal Water District:				
State Water Project	California Water Service Co.(Hermosa/Redondo)***	13,907	13,971		
	California Water Service Co. (Dominguez)	29,372	27,095		
	El Segundo, City of	8,861	9,085		
	Golden State Water Co.	27,748	22,382		
	Hawthorne, City of (California Water Service Co Lease)	4,723	4,554		
	Inglewood, City of	7,527	7,689		
	Lomita, City of	2,720	2,583		
	Los Angeles County Department of Public Works #	11,162	7,609		
	Los Angeles County Waterworks District No. 29 ##				
	Manhattan Beach, City of	5,721	5,278		
	West Basin MWD Subtotal	111,741	100,246		
Colorado River and State Water Project	Torrance, City of	21,100	19,306		
Owens River-Mono Basin, Colorado River, and State Water Project	Los Angeles, City of	38,037	37,055		
	200 / 11.90.000, 01.9 0.				
	Total Imported Water	208,411	191,922		
Recycled Water					
	West Basin Municipal Water District:				
	California Water Service Co.	141	145		
	California Water Service Co. (Hawthorne Lease)	118	85		
	California Water Service Co. (Dominguez)	3,610	4,690		
	El Segundo, City of	8,201	7,865		
	Golden State Water Co.	523	552		
	Inglewood, City of	797	650		
	Inglewood Unified School District	68	56		
	Los Angeles Department of Water and Power	313	360		
	Manhattan Beach, City of	316	288		
	Torrance, City of	6,059	6,389		
	Water Replenishment District #	9,104	11,129		
	Total Recycled Water	29,250	32,209		

^{*} Does not include nonparty imports.

^{**} Includes water sold to WRD for the Alamitos Barrier; does not include water extracted from Central Basin and used in West Coast Basin.

^{***} Palos Verdes is not in Watermaster Service Area; imported 22,911 AF; is excluded.

[#] West Coast Basin and Dominguez Gap Barrier Projects.

^{##} Not in Watermaster Service area; 2007-2008 imported 10,654 AF; is excluded.

TABLE 10. GROSS WATER USE In acre-feet

	In acre-fe	eet			
	Total				
Party	Groundwater		chased Supply Within Basin**		Total Water
	Extracted	Imported* \	Within Basin" R	ecycled	Use
ABC Nursery, Inc.	24.46				24.46
Allied-Signal, Inc (Torrance)	0.00				0.00
Asahi Fancy Koi, Inc.	0.00				0.00
Atlantic Richfield Company (BP Carson Refinery)	1,727.28		7,951.59	4,090.98	13,769.85
Automation Industries, Inc.	0.00				
Black, Dana	0.00				0.00
CBS, Inc. California-American Water Co. ***	0.00 0.00	4,103.04 #	+		0.00 4,103.04
California Water Service Company	0.00	4,103.04 7	r		4,105.04
(Excludes Palos Verdes imports.)	898.67	13,971.00		145.00	15,014.67
California Water Service Co. (Hawthorne Lease)	110.04	4,554.00		85.00	4,749.04
California Water Service Company (Dominguez)	6,230.36	27,094.80 #	##	4,690.00	38,015.16
Carson-Harbor Village Mobile Home Park	0.00				0.00
Carson-Madrona Company	0.00				0.00
Century Builders Chandler Palos Verdes Sand/Gravel	0.00 320.28				0.00 320.28
Chevron U S A Inc.	0.00				0.00
Coastline Church of Christ	0.00				0.00
Conocophillips Company	1,722.96		8,594.39		10,317.35
Curtis, Owen W.	0.00				0.00
Delaney, Golda, Estate of	0.00				0.00
El Segundo, City of	0.00	9,085.00		7,865.00	16,950.00
Englesma, Susan Trust Evergreen America Corporation	0.00 0.00				0.00 0.00
Fujimoto, SR, ST, JK	6.55				6.55
Gillingham, Florence R. et al	0.00				0.00
Golden State Water Company	11,638.10	22,382.00		552.00	34,572.10
Hillside Memorial Park	90.61		50.00 E		140.61
Honold, Kristin Brandsma	0.00				0.00
Hughes Aircraft Company	0.00				0.00
Inglewood, City of	3,751.00	7,689.00		650.00	12,090.00
Inglewood Park Cemetery Inglewood Unified School District ***	0.00			56.00	0.00 56.00
Kinder Morgan Liquids Terminals, LLC	0.00			30.00	0.00
Leuzinger, Emma L., Estate of	0.00				0.00
Lomita, City of Water System	0.00	2,583.00			2,583.00
Long Beach, City of	0.00	35,315.10			35,315.10
Lopes, Frank	0.00				0.00
Los Angeles, City of Department of Water and Power		37,055.00		360.00	37,415.00
Los Angeles County Recreation Facilities Los Angeles County Sanitation Dist 2	189.37 176.45		386.62		189.37 563.07
Los Angeles County Waterworks Dist 29	0.00	10,654.00	300.02		10,654.00
Loyola Marymount University	0.00	.0,0000			0.00
Manhattan Beach, City of	983.66	5,278.00		288.00	6,549.66
Mayflower Nurseries	0.00				0.00
McDonnell Douglas Corporation	0.00				0.00
Mobil Oil Corporation	1,078.09				1,078.09
Mori, Roy H and Kenji Myron Z. Chlavin	0.00 1.32				0.00 1.32
Northrop Corporation	0.00				0.00
Nozaki, Sumikichi	0.00				0.00
Pacific Crest Cemetery Company	73.26				73.26
Palos Verdes Begonia Farm	0.00				0.00
Rehor, Josephine P	0.00				0.00
Rhodia, Inc.	139.26		644.20		783.46
Rolling Hills Vista Roman Catholic Archbishop of LA	0.00 283.41				0.00 283.41
Signal Hill, City of (nonparty)	0.00				0.00
Southern California Edison Co.	32.38				32.38
Tesoro Refining and Marketing Co.	5,317.69		2,066.40		7,384.09
Torrance, City of	3,043.15	19,306.20		6,389.00	28,738.35
Torrance, City of (Mobil)	0.00	<u> </u>			0.00
Vukelich, Mike Jr.	44.84			4 400 5 5	44.84
Water Replenishment District ***	0.00			1,129.00	11,129.00
Watson Land Company Watt Industrial Properties	0.00 0.00		50.00 E		50.00 0.00
Western Water Service Company (long term lease)	0.00				0.00
Wiseburn School District	0.00				0.00
Zeigler, Maxwell T.	0.00				0.00
	37,883.19	199,070.14	19,743.20 3	2,209.00	292,996.51

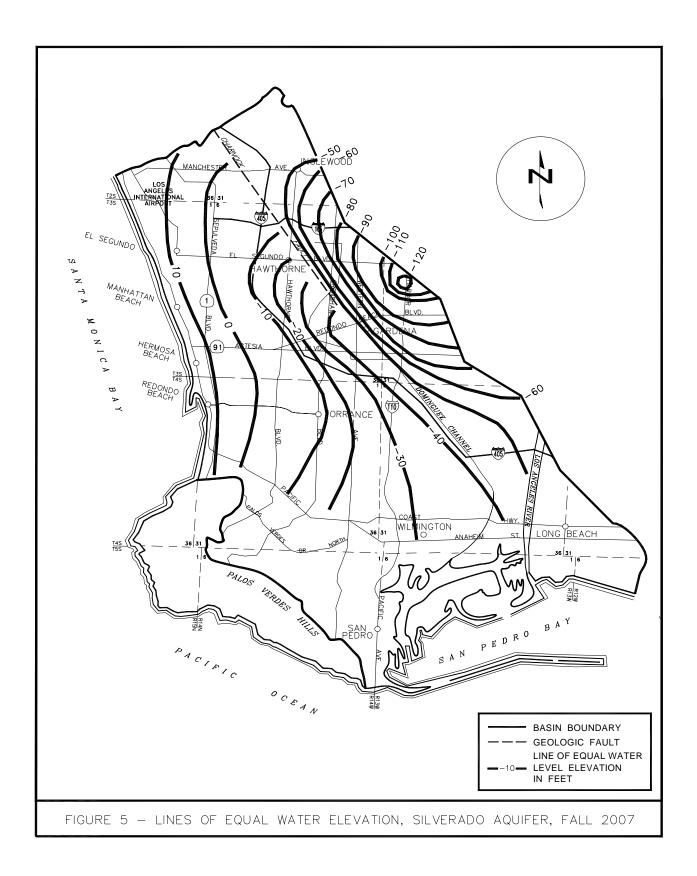
^{*} Import from MWD or member agency.

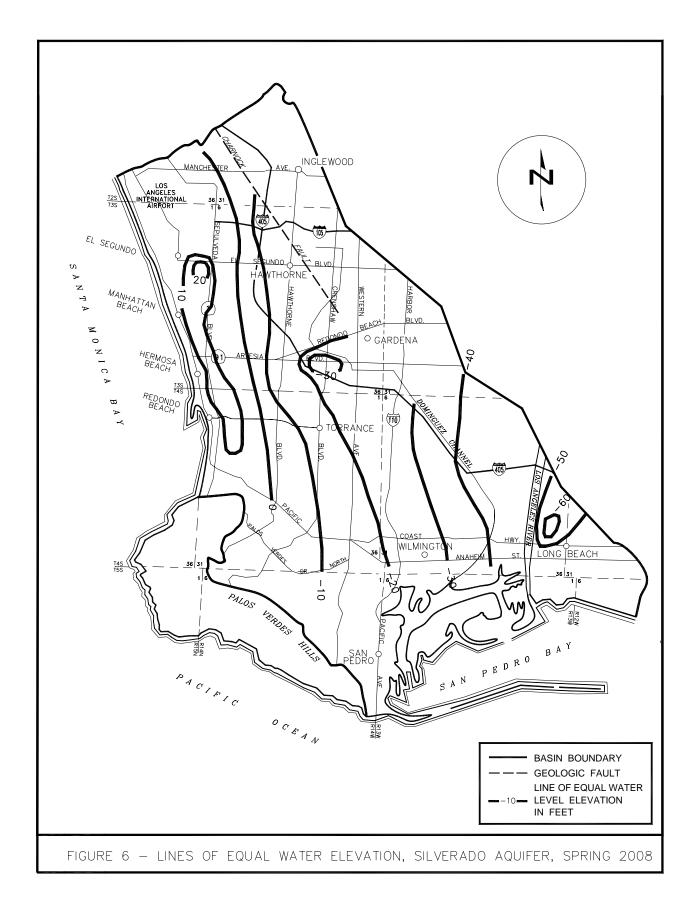
^{**} Purchased from municipal, mutual, or public utility water agency.

^{***} Nonparty

E Estimated value

^{# 2,377.74} af pumped in Central Basin and imported to West Basin; 1,725.30 af purchased from WBMWD totaling 4,103.04 af. ## Includes deliveries to ARCO (BP Carson Refinery), 7,951.59 af Potable and 4,090.98 af Recycled water.





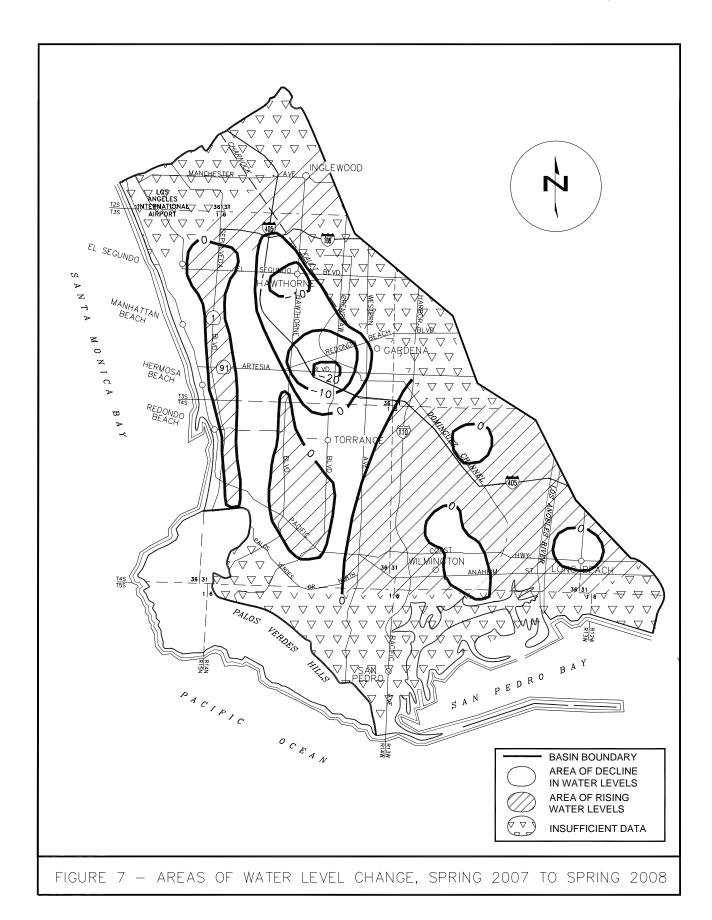


TABLE 11. APPROVED BUDGET

Total budget payable by Parties	\$ 250,000.00
Estimated carryover from previous year (+) deficit, (-) credit	\$ 7,000.00
Total amount to be billed	\$ 257,000.00

TABLE 12. APPORTIONMENT OF PARTIES' SHARE OF BUDGET

Party	Adjudicated Right in acre-feet	Total Amount Due	Amount* Paid
A B C Nursery, Inc Atlantic Richfield Company Black, Dana Brandsma California Water Service Company	24.10	96.61	96.61
	5,309.00	21,282.83	22,346.97 *
	11.80	47.30	47.30
	4,070.00	16,315.90	16,315.90
Ca. Water Service Co. (Dominguez)	10,417.45	41,761.68	41,761.68
Chandler Palos Verdes San/Grav Co	294.20	1,179.39	1,179.39
Chevron USA Inc	4,601.30	18,445.78	18,445.78
ConocoPhillips Company	6,170.00	24,734.42	24,734.42
El Segundo, City of	953.00	3,820.41	3,820.41
Engelsma. Susan Trust	12.10	48.51	48.51
Fujimoto, S.R. & S.T. & J.K.	20.00	80.18	84.19 *
Golden State Water Company	7,502.24	30,075.13	30,075.13
Hollywood Park Land Company, LLC	282.00	1,130.49	1,187.01 *
Honold, Kristin Brandsma	11.80	47.30	47.30
Kinder Morgan Liquids Terminals, LLC	167.00	669.47	702.94 *
California Water Service Co./Hawthorne, City of	1,882.00	7,544.60	7,544.60
Hillside Memorial Park	92.30	370.01	370.01
Inglewood, City of	4,449.89	17,838.81	17,838.81
Los Angeles, City of	1,503.00	6,025.26	6,326.52 *
Los Angeles County Recreation Facilities	363.70	1,458.01	1,458.01
Los Angeles County Sanitn Dist 2	102.00	408.90	408.90
Lomita, City of Water System	1,352.00	5,419.92	5,419.92
Manhattan Beach, City of	1,131.20	4,534.78	4,534.78
Mobil Oil Corporation	2,596.40	10,408.50	10,408.50
Pacific Crest Cemetery Company	39.40	157.95	157.95
Rhodia, Incorporated	521.00	2,088.60	2,088.60
Roman Catholic Archbishop of L A	72.30	289.84	289.84
Shell Oil Company	1,019.50	4,086.99	4,086.99
Shell Oil Products US	3,432.00	13,758.27	13,758.27
Southern California Edison Co	57.10	228.90	228.90
Torrance, City of	5,638.86	22,605.17	22,605.17
Vukelich, Mike Jr.	10.00	40.09	42.09 *
TOTALS	64,108.64	257,000.00	258,461.40
*A Total of \$1,461.40 was collected in late fees.			

TABLE 13. TRANSFERS OF ADJUDICATED RIGHTS (in acre-feet)

Party	Transaction	Amount	Recordation Date		Party	Net Lea	se
California Water Service Co	Lease With Flex Lease Lease	-100.00 -70.00 -500.00	6/24/2008 12/20/2007 6/26/2008	TO	Los Angeles County Sanitin Dist 2 Pacific Crest Cemetery Co Tesoro Refining and Marketing Company	-670.00	
Ca Wtr Service Co/Hawthorne	Lease With Flex	1,882.00	7/3/2007	FROM	Hawthorne, City of	1,882.00	<u>a/</u>
Chevron U S A, Inc	Lease With Flex Lease With Flex		7/3/2007 7/3/2007		Golden State Water Company Western Water Service Co	-3,901.30	<u>b/</u> <u>c/</u>
Engelsma, Susan Trust	Lease With Flex	-12.10	7/3/2007	ТО	Myron Z. Chlavin and Nettie Desser Trust and JHD Properties, LLC	-12.10	<u>d/</u>
Golden State Water Company	Lease With Flex Lease With Flex	3,651.30 282.00			Chevron U S A, Inc Hollywood Park Land Co, LLC	3,933.30	<u>b/</u>
Hawthorne, City of	Lease With Flex	-1,882.00	7/3/2007	ТО	Ca Wtr Service Co/Hawthorne	-1,882.00	<u>a/</u>
Hollywood Park Land Co, LLC	Lease With Flex	-282.00	6/30/2008	ТО	Golden State Water Company	-282.00	
Los Angeles County Sanitin Dist 2	Lease With Flex	100.00	6/24/2008	FROM	California Water Service Co	100.00	
Myron Z. Chlavin and Nettie Desser Trust and JHD Properties, LLC	Lease With Flex	12.10	7/3/2007	FROM	Susan Engelsma Trust	12.10	<u>d/</u>
Pacific Crest Cemetery Co	Lease	70.00	12/20/2007	FROM	California Water Service Co	70.00	
Roman Catholic Archbishop of LA	Lease With Flex	366.00	4/21/2008	FROM	Torrance, City of	366.00	
Shell Oil Co	Lease With Flex	-1,019.50	7/3/2007	ТО	Tesoro Refining and Marketing Company	-1,019.50	<u>e/</u>
Tesoro Refining and Marketing Company	Lease Lease With Flex	500.00 1,019.50			California Water Service Co Shell Oil Co	1,519.50	<u>e/</u>
Torrance, City of	Lease With Flex	-366.00	4/21/2008	ТО	Roman Catholic Archbishop of LA	-366.00	
Western Water Service Co	Lease With Flex	250.00	7/3/2007	FROM	Chevron U S A, Inc	250.00	<u>c/</u>

^{*} Lease with flex: carryover provisions included with lease.

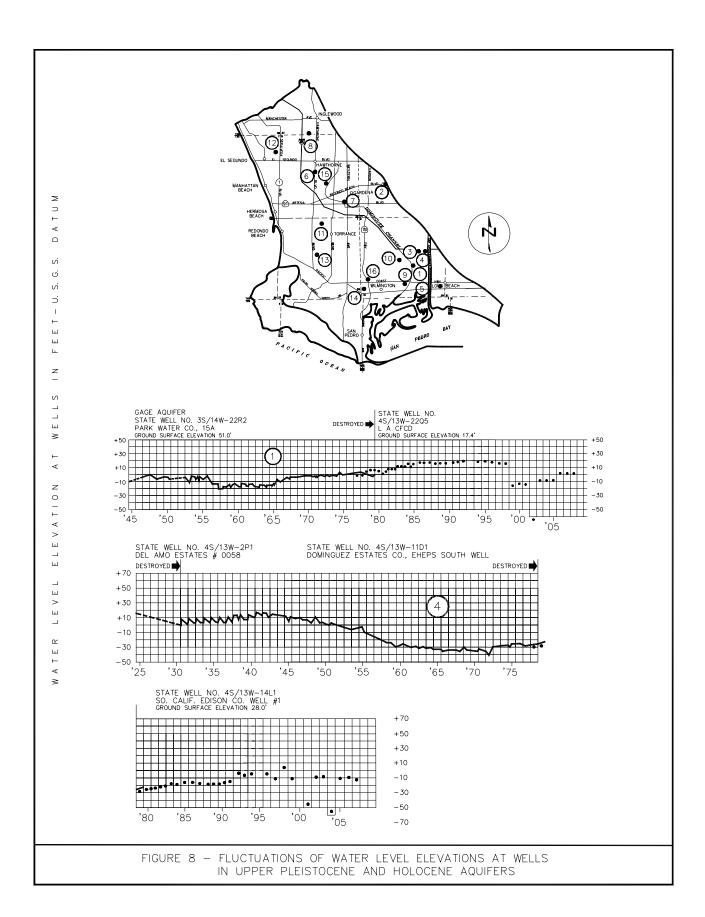
a/Long-term lease, 1996-2010 (1,882.00 acre-feet). City of Hawthorne to California Water Service Co/Hawthorne Lease.

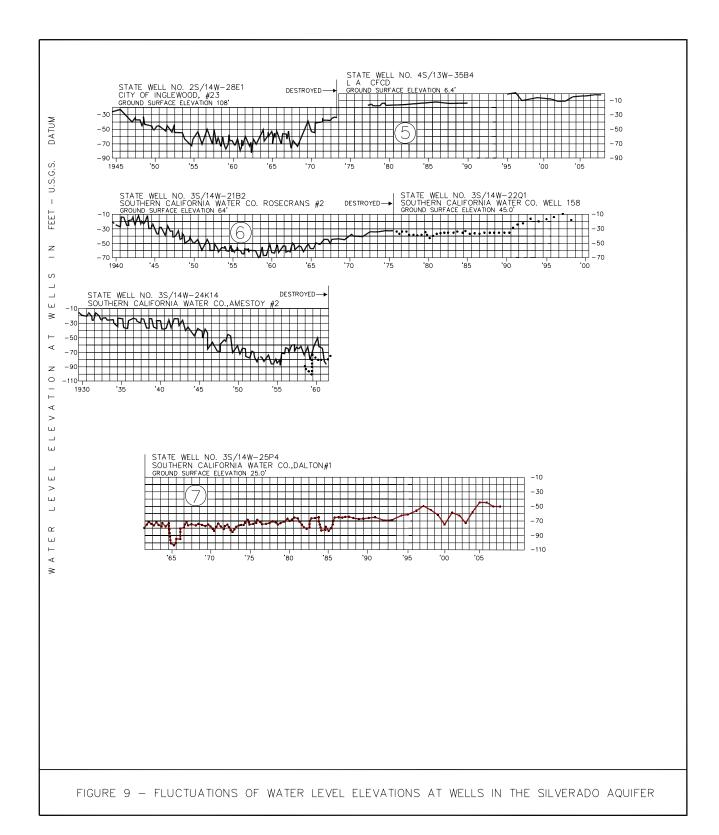
b/Long-term lease, 1999-2013 (3,651.30 acre-feet). Chevron U S A, Inc to Golden State Water Company.

c/Long-term lease, 1999-2013 (250.00 acre-feet). Chevron U S A, Inc. to Western Water Service Company.

<u>d/</u> Long-term lease, 2007-2016 (12.10 acre-feet), Susan Engelsma Trust to Myron Z. Chlavin and Nettie Desser Trust and JHD Properties, LLC.

e/Long-term lease, 2007-2012 (1,019.5 acre-feet). Shell Oil Company to Tesoro Refining and Marketing Company.





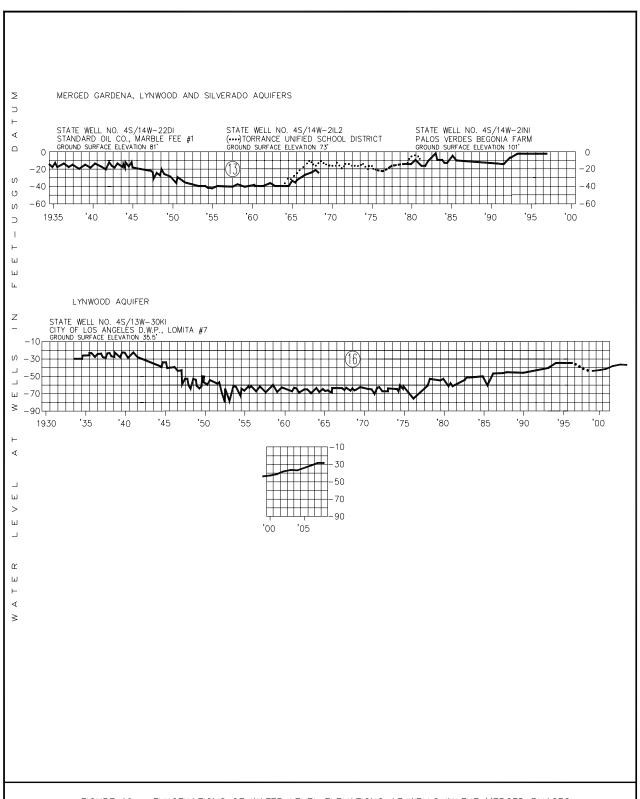


FIGURE 10 - FLUCTUATIONS OF WATER LEVEL ELEVATIONS AT WELLS IN THE MERGED PHASES OF SILVERADO AND LYNWOOD AQUIFERS

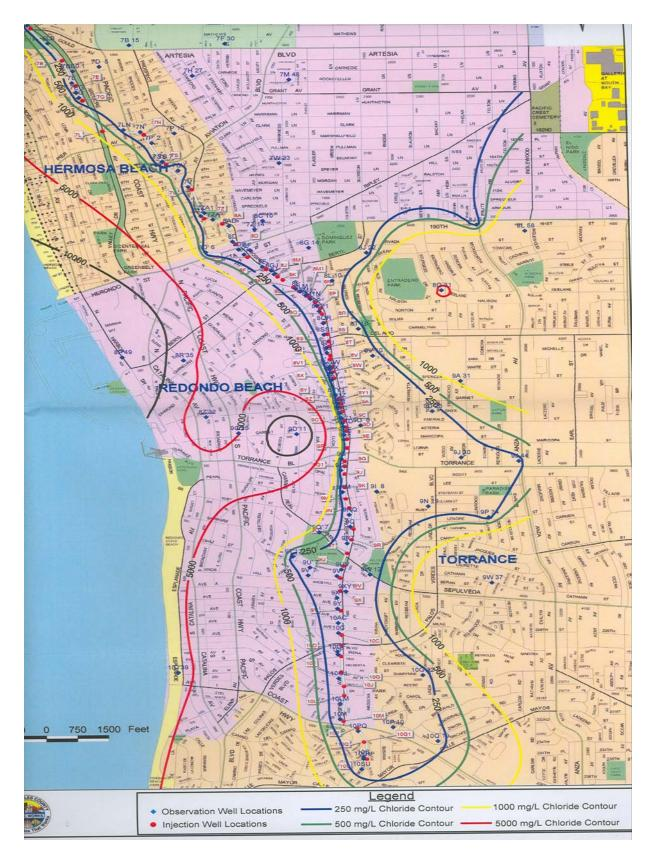


FIGURE 11A - CHLORIDE CONTENT IN SILVERADO AQUIFER (South), September 2007 (Figure from L.A. County Department of Public Works)

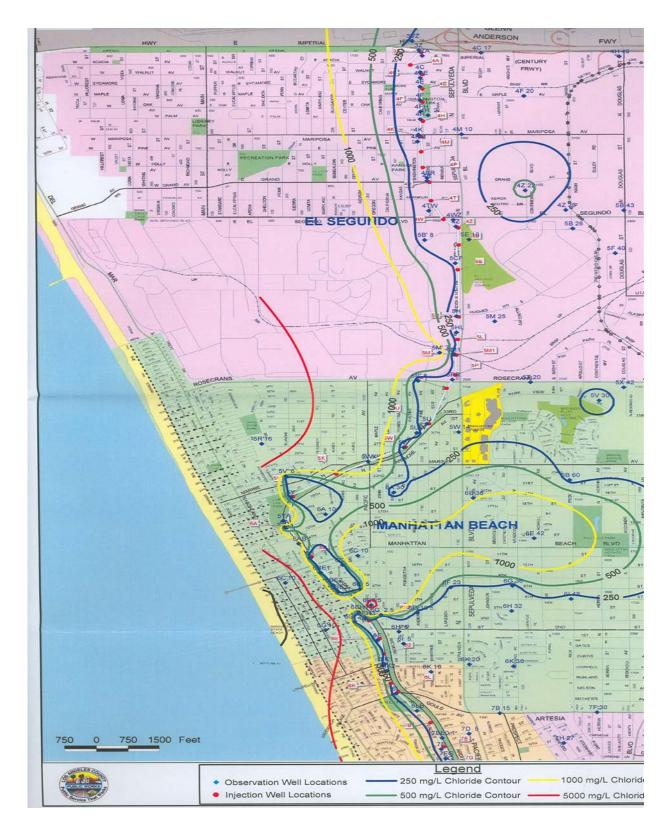


FIGURE 11B – CHLORIDE CONTENT IN SILVERADO AQUIFER (North), September 2007 (Figure from L.A. County Department of Public Works)

APPENDIX A

CONTINUING HISTORY OF WATERMASTER SERVICE AND ADMINISTRATION OF THE JUDGMENT

<u>History of Water Resources Development</u>

The absence of adequate surface water supplies in the West Coast Basin forced the early development of groundwater sources. In 1870, the communities of Inglewood and Long Beach tapped the artesian aquifers and springs east of the Newport-Inglewood Uplift. When these stopped flowing, water users were forced to drill shallow wells. By 1904, about 100 wells were producing a combined total of 10,000 acre-feet annually.

The techniques used to develop groundwater were advanced dramatically in 1909 with the advent of the deep-well turbine pump. Its tremendous adaptability and superior operating characteristics gave countless users access to efficient water wells. Dependable sources of water attracted industry and agriculture, and in time the demand for water exceeded the rate at which the Basin was being replenished naturally. Water levels throughout the Basin dropped below sea level in the 1920s, and wells along Santa Monica Bay were abandoned because the water was too salty. By 1932, the entire coastal reach of the Basin had been invaded by sea water.

Groundwater quality deterioration continued until 1945, when the California Water Service Company, the City of Torrance, and the Palos Verdes Water Company filed suit in the Los Angeles County Superior Court. Their objectives were to quiet title to the groundwater rights of each pumper and to establish control over groundwater extractions from the Basin. Other organizations moved to support the litigation, and the West Basin Water Association was formed in 1946. A plan to manage the Basin's water resources was set up to (1) provide a supplemental supply for major producers, (2) limit groundwater extractions, and (3) create an exchange pool to provide pumping rights for users not having access to supplemental water.

The first of these steps was realized in 1947 when the West Basin Municipal Water District was formed to distribute water from the Colorado River. The District was annexed to the Metropolitan Water District of Southern California in 1948, and that year Colorado River water began flowing into the West Coast Basin, followed by State Water Project water in 1974.

In 1946, the second and third steps were taken with the Court's preliminary hearings to define the groundwater problem and outline those areas needing more information. The Court asked the Department of Water Resources (DWR) to define the boundaries and determine the geohydrologic characteristics of the West Coast Basin. DWR spent six years analyzing the physical properties of the Basin. The major water producers also retained an Engineering Advisory Committee to aid in the investigation. As more information became available, the full magnitude of the problem became evident. In 1949, an amended complaint added 340 parties to the suit. A Report of Referee was filed with the Court on September 15, 1952.

Several years passed before water users became sufficiently alarmed by groundwater conditions to draft an Interim Agreement that reduced groundwater extractions until a final judgment could be approved. The Court approved the agreement on February 16, 1955, and appointed DWR as Watermaster to administer it.

A Final Report of Referee, filed on June 8, 1961, included data on groundwater conditions between 1950 and 1956. The report provided the information needed to draft the final judgment. On August 18, 1961, after 16 years of litigation, the Court rescinded the Interim Agreement and signed the West Coast Basin Judgment. The Judgment retained DWR as Watermaster.

A second suit, often called the American Plant Growers Case, was filed on October 31, 1956. As a result, 76 additional parties were placed under jurisdiction of the Court on March 24, 1966. Appendix B lists all parties originally under jurisdiction of the Court and all successors in interest.

The Judgment was amended on March 21, 1980, to provide for a transition in the administrative year from a water year (October 1 to September 30) to a fiscal year (July 1 to June 30). Under the Judgment, this transition, in turn, contained a short administrative year of nine months--October 1, 1980, to June 30, 1981. The administrative year starting July 1, 1981, was on a fiscal year basis.

The Judgment was further amended on September 24, 1981, to (1) establish a nonconsumptive water use right subordinate to the adjudicated rights and to permit Hughes Aircraft Company to become a party with zero water rights and (2) authorize the production and disposal of water from wells to analyze and find a method of well operation for correction of increased salinity resulting or potentially resulting from sea water intrusion.

The Judgment was again amended on March 12, 1984, to provide for nonconsumptive additional water production to recover old refined oil and to clean up the basin. The Atlantic Richfield Company was given a 5-year permit to operate an oil recovery project; because all the water produced is returned to the basin, there will be no charge to the Party's production. The Judgment was further amended on March 8, 1989, to revise the provisions for nonconsumptive clean-up operations. Chevron USA Inc. was given a permit for hydrocarbon clean-up on August 16, 1988. This permit was modified to allow the Party to increase the actual nonconsumptive production up to 5,600 acre-feet. Following an October 22, 1991 hearing, Mobil Oil Corporation was granted a permit for hydrocarbon clean-up under its Torrance Refinery.

The Judgment was further amended on July 7, 1993, effective retroactively to June 30, 1993, to modify the carryover provisions for unpumped water to 2 acre-feet or 20 percent of Adjudicated Right, whichever is greater. The over extraction provisions remained at 10 percent or 2 acre-feet of Adjudicated Right, whichever is greater. The over production has to be made up the following year.

The Judgment was amended on August 30, 2001, to allow the Water Replenishment District to annually extract up to 3,300 acre-feet of saline water at its Goldsworthy

Desalter wells without obtaining an Adjudicated Right, provided that the chloride content of the water extracted exceeds 1,000 ppm. The Court Order dated June 24, 2002, amended the August 30, 2001, Judgment by operating the Goldsworthy Desalter below required chloride level until December 31, 2002.

An Order dated November 9, 2006, amended the June 24,2002, order and allowed operation of the desalter using water below the prescribed chloride content and without adjudicated rights until April 23, 2007.

An order dated April 23, 2007, rescinded all prior orders; thus, all exemptions for the desalter were voided. Effective the same day, the City of Torrance began utilizing its water rights to operate the facility.

On July 24, 2007, Judge Aragon again voided previous orders and exemptions as of April 23, 2007. Effective April 23, 2007, the City of Torrance began utilizing its water rights for all extractions from the Goldsworthy Desalter well.

Watermaster Service

DWR forms Watermaster Service Areas at the request of water users or by order of the Superior Court.

Once a month, each groundwater pumper reports its extractions to the Watermaster and each water right account is revised by computation of (1) the amount pumped during the previous month, (2) the total amount pumped thus far during the current fiscal year, and (3) the amount that can legally be pumped during the remainder of the fiscal year. Each pumper receives an updated copy of its account every month.

Accurate measurement of groundwater extractions is absolutely necessary to the success of the Basin's management plan. Therefore, the goal of Watermaster field staff is to calibrate the water meter on every active water well at least once every two years. All available means, including system efficiency tests, are used to confirm water meter test results. Inaccurate meters must be repaired or replaced within 30 days of the date Watermaster sends a letter informing a party that a meter does not register accurately. Follow up tests on repaired meters and initial tests on new meters are scheduled whenever necessary.

Annually in the fall and in the spring the depth to the static groundwater level is measured in about 130 water wells in the Basin. The measurements are used to prepare fall and spring contour maps of groundwater elevations and spring-to-spring maps of areas of equal change in elevation over a one-year period.

Groundwater Recharge

Natural replenishment of the Basin's groundwater supply is limited to underflow from the Central Basin, which bounds the West Coast Basin on the east.

Water spread in the Central Basin percolates into aquifers there, and eventually some groundwater crosses the Newport-Inglewood Uplift to supplement the groundwater supply in the West Coast Basin. Although the recharge water is not directly applied to the West Coast Basin, this recharge process returns large quantities of water to the ground and substantially increases natural subsurface flow from the Central Basin to the West Coast Basin. Effectiveness of the process is limited to the space available in one basin for spreading facilities and to the other basin's capability for accepting the water.

In-Lieu Replenishment

During the 1965-1966 water year, the Water Replenishment District of Southern California (WRD) began a program of in-lieu replenishment. Any producer with access to supplemental water may use in-lieu replenishment water instead of water pumped from the ground. The program may be used to:

- 1. Alter pumping patterns within a groundwater basin;
- 2. Replenish areas of low transmissivity where conventional recharge techniques are ineffective;
- 3. Heighten the effect of injecting water to form a sea water barrier by reducing nearby extractions;
- 4. Reduce the amount of replenishment water purchased by WRD; or
- 5. Reduce the annual groundwater extraction from the West Coast Basin.

Sea Water Intrusion Barrier Projects

Sea water intrusion into the West Coast Basin from Santa Monica Bay has been effectively halted by the West Coast Basin Barrier Project, which consists of a line of 153 injection wells that runs inland from and roughly parallel to the coastline between Los Angeles International Airport and the Palos Verdes Hills (Figure 3).

The Los Angeles County Department of Public Works (LACDPW), which operates the project, injects State Water Project water, Colorado River water, and recycled water into the barrier to create a pressure ridge that impedes the inland movement of a salt water front and maintains protective groundwater elevations in the Silverado and "200-foot sand" aquifers.

LACDPW is working on regularly scheduled injection well redevelopment activities with the West Basin Municipal Water District and on the installation of Phase 1 of a telemetry system at the West Coast Basin Barrier Project together with the installation of Phase 2 of cathodic protection of the Barrier Water Supply Facilities Improvement Project, a barrier project condition assessment, and a groundwater modeling project.

The West Basin Municipal Water District has completed a tertiary treatment system to treat reclaimed water from the Hyperion wastewater treatment plant to produce water of

acceptable quality to use for injection instead of State Water Project water and Colorado River water. Delivery of water from the plant, which includes reverse osmosis as a final treatment process, began in June 1995.

A second barrier to sea water intrusion was built by LACDPW along San Pedro Bay. This project, called the Dominguez Gap Barrier Project, started operating during February 1971 in a manner similar to that of the West Coast Basin Barrier Project. In November 2002, LACDPW added 12 observation wells and 33 injection wells to the Dominguez Gap Barrier, extending it eastward. The injection wells, which were constructed at 17 sites, inject water into two aquifer zones at each site. The construction of a waterline and appurtenances for the new wells started in February 2003 and was completed in December 2004. These improvements are intended to stem leakage around the northeast terminus of the barrier.

The WRD is working with the City of Los Angeles Department of Water and Power (LADWP) and the LACDPW to bring recycled water to the Dominguez Gap Barrier Project. Construction of an Advanced Water Treatment Facility was completed in 2003. Construction of the recycled water pipeline to the Dominguez Barrier is complete. In February 2006, the LADWP started the Harbor Recycled Water Project to deliver recycled water to the Dominguez Gap Barrier.

Desalter Projects

In 1993, the West Basin Municipal Water District constructed a 1.5 million gallon per day desalting plant (Brewer Desalter) in the City of Torrance to treat brackish groundwater. The desalter is to demonstrate desalting technology and to improve groundwater quality and management. The desalter is operated by California Water Service Company.

The WRD has constructed and is operating the Goldsworthy Desalter plant. The plant is located in the City of Torrance field services facility and is desalting approximately 210 acre-feet of saline groundwater per month. The salinity of the extractions exceeded 1,000 ppm chloride through March 2006 but has been below 1,000 ppm since then. Effective April 23, 2007, the City of Torrance is using its water rights to operate the desalter.

Water Recycling Program

The West Basin Municipal Water District has constructed a water recycling plant in El Segundo. Annually, the plant recycles 70,000 acre-feet of effluent from the City of Los Angeles' Hyperion treatment plant for distribution to industrial and landscape users and into the West Coast Basin Barrier. Initial deliveries started in June 1995.

Groundwater Levels

The volume of groundwater stored in the West Coast Basin is constantly changed by variations in subsurface inflow and outflow, barrier recharge, extractions, and, to a lesser degree, precipitation. The Silverado aquifer, underlying most of the West Coast Basin, is the most productive aquifer in the Basin. Ranging from 100 to 500 feet in thickness, it yields 80 to 90 percent of the groundwater extracted annually.

Contours of groundwater surface elevations are shown in Figures 5 and 6, and the summarization of changes in water level elevations is shown in Figure 7.

State Well Numbers have been assigned to water wells in the Basin (Figure 12).

Water Use

Population increase and industrial growth in the West Coast Basin caused water demand to increase substantially from 1943 to 1970 when growth leveled off. Prior to 1955, groundwater extractions met most of the demand. However, when the Judgment reduced extractions, imported water became the largest component of the Basin's water supply.

Figure 13 shows annual groundwater extractions and total water use since 1933.

Administration of the Judgment

The West Coast Basin Judgment contains provisions for the Parties to obtain additional pumping rights, to exceed their entitled extractions, or otherwise to make variations in their annual pumping. The procedure thus established is described below.

Exchange Pool

The Court and parties foresaw that adjudicating water rights and limiting total extractions from the Basin would not be satisfactory to all parties. As a consequence, Paragraph VI of the Judgment authorized a water Exchange Pool to provide additional water rights to members without supplementary water. Membership in the Exchange Pool is voluntary, and any party can join by filing an "Intention to be Bound by Paragraph VI of the Judgment" with the Watermaster and the Court. When the Exchange Pool is activated, members of it are referenced with an asterisk in Appendix B. Recipients of Exchange Pool water may pump the amounts released to them in addition to their Adjudicated Right. The amounts parties may release are limited by the Judgment; however, there have been no requests for Exchange Pool water during Fiscal Year 2007-2008.

Once each July, the Watermaster opens the Exchange Pool to permit this intermember exchange of water rights. The Pool is in operation when the Watermaster asks each member to estimate its water requirement and supply for the next year. If a member

has supplemental water in addition to its Adjudicated Right and if its total supply exceeds its estimated requirement, it must make a Mandatory Offer to lease a portion of its pumping right equal to the difference between its Adjudicated Right and half its estimated requirement. Under no circumstance, however, can the Mandatory Offer and the estimated requirement together exceed the total supply. This limits the Mandatory Offer to an amount which can be replaced with supplemental water. Another type of offer is called the Voluntary Offer. Any member may voluntarily offer pumping rights to the Exchange Pool if its water supply exceeds its estimated requirement and if it has no supplemental supply. However, the Watermaster must allocate all Mandatory Offers before using the Voluntary Offers. Voluntary Offers have not been used for several years.

The charge for a Mandatory Offer cannot exceed the price per acre-foot of replacement water; the charge for a Voluntary Offer cannot exceed the price per acre-foot charged by the West Basin Municipal Water District for imported water. The Watermaster determines the amount of water needed and computes the average price to be paid. The cost per acre-foot is the weighted average price per acre-foot of all offers required to meet requests.

If a member's estimated water requirement exceeds its total water right, including leases, and if it has no supplemental supply, the difference may be requested from the Exchange Pool.

Transfers of Adjudicated Rights

Appendix B contains samples of recommended lease and sale agreements. The Watermaster recommends that documents be prepared on 8-1/2 x 11-inch paper.

Any necessary additions to the recommended agreement may be made by attaching another page.

In leasing, buying, or selling water rights, parties should be specific as to the type being exchanged, (i.e., Adjudicated Right, carryover). All leases should specify both amount of Adjudicated Right, to the nearest 0.01 acre-foot, and period of lease. All water right leases should be made on a fiscal year basis, (i.e., July 1 through June 30 of the following year).

The Watermaster keeps a list of parties who have expressed their interest in buying, selling, or leasing water rights. Any party wishing to be listed should call the Watermaster. This is not done as a Court-required function of Watermaster service. It is a courtesy informally administered to assist parties unable to resolve problems regarding an excess or deficiency of water rights. Watermaster makes no recommendation regarding transactions conducted relative to the use of this service. The names of all parties using this service are available in the Watermaster's office and may be obtained by telephone, visit to the office, or at our website http://www.sd.water.ca.gov/.

Rights to Store Water

In this section, the paragraphs entitled *Appellate Decision*, *WRD Interim Storage Rules*, and *Storage Projects* present information on some actions and activities that primarily involve the Central Basin and its parties. However, the information is included here because implementation of some actions and activities related to these topics may also significantly affect the water resources and the parties in the West Coast Basin.

Appellate Decision: The Cities of Long Beach, Downey, Lakewood, Signal Hill, Santa Fe Springs, Pico Rivera, and Paramount and Southern California Water Company, California Water Service Company, Montebello Land and Water Company, South Montebello Irrigation District, and Tract 349 Mutual Water Company filed suit to amend the Central Basin Judgment to allow parties to store water in the Central Basin. The Superior Court denied the petition, but the parties appealed. On June 12, 2003, the California Appeals Court released its opinion, which denied the proposed amendment.

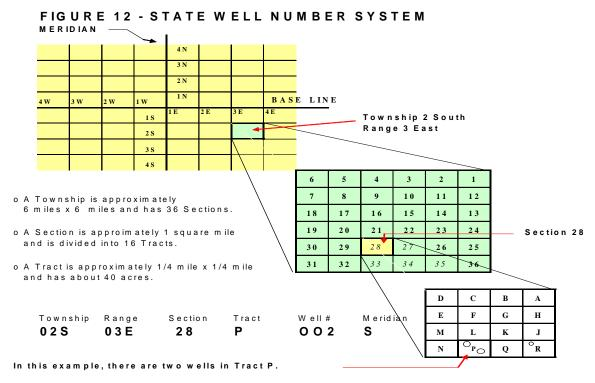
Conjunctive Use Working Group: Starting in 2002, DWR began assembling the parties interested in discussing storage and conjunctive use in the groundwater basins. The first meeting of a Conjunctive Use Working Group (Working Group) was on July 24, 2003. Numerous meetings were held in 2003 and 2004. In late 2004 and early 2005, offers and counter offers were exchanged. After many additional meetings of the Working Group and its committees, the Working Group held its last meeting on April 19, 2005.

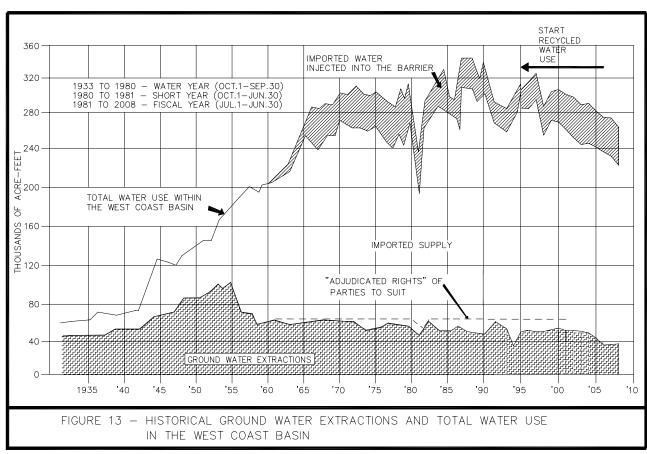
Discussions started again at the November 6, 2007, meeting of the group. The next full group meeting was held on January 14, 2008.

WRD Interim Storage Rules: On March 30, 2005, WRD sent out "Solicitation of Public Comments for Rules to Coordinate Storage of Water in Southeast Los Angeles County". These draft rules proposed to govern storage of water in the groundwater basins "outside the judgment." The Interim Rules were adopted by WRD May 18, 2005. Watermaster has taken no official position with regard to WRD's ability to address storage without modifying the Central Basin Judgment.

Storage Projects: Prior to WRD's adoption of the Interim Rules, WRD and the City of Long Beach signed an agreement governing the City's groundwater storage project in the Central Basin. The City of Compton signed a similar agreement with MWD for its storage project in Central Basin.

In early 2006, at the request of the parties, DWR recommended that the stakeholders return to the table to discuss how groundwater storage projects might be acceptable under new facilitation. DWR recommended that the stakeholders employ a facilitator with expertise in California water issues. The stakeholders agreed, and WRD agreed to hire and to pay for the services of a new facilitator. Discussions began in November 2007 and have continued to the present. A draft framework has been proposed, and parties are working on judgment amendments.





APPENDIX B

ADJUDICATED RIGHTS OF WEST COAST BASIN PARTIES

Will be provided upon request

Suggested Samples of Documents for Transferring Water Rights 44

Succession of Adjudicated Rights in West Coast Basin – June 2008 45

There have been no requests for Exchange Pool water.

(Documents supporting yearly leases not included in annual report)

SUGGESTED SAMPLES OF DOCUMENTS FOR TRANSFERRING WATER RIGHTS

YEARLY LEASE	PERMANENT TRANSFER
WATER RIGHT LICENSE AND AGREEMENT For a valuable consideration, THE JOHN DOE COMPANY hereby grants to John Smith: a license to extract acrefeet of Licensor's Adjudicated Right allocated to Licensor (or predecessors in interest) under and pursuant to Judgment dated August 18, 1961 and entered in Los Angeles Superior Court Case No. 506806 entitled "California Water Service Company, et al. vs. City of Compton, et al."during the period commencing July 1, 20 and continuing to and including June 30, 20	DEED OF WATER RIGHTS For a valuable consideration, JOHN SMITH hereby sells and transfers to THE JOHN DOE COMPANY: The Right to extract acre-feet of grantor's Adjudicated Right allocated to grantor (or predecessors in interest) under and pursuant to Judgment dated August 18, 1961 and entered in Los Angeles Superior Court Case No. 506806 entitled "California Water Service Company, et al. vs. City of Compton, et al."
Said License is granted subject to the following conditions: (1) Licensee shall exercise said right and extract the same on behalf of THE JOHN DOE COMPANY during the period above specified and put the same to beneficial use and Licensee shall not by the exercise hereunder of said right acquire any right to extract water independent of the rights of Licensor. (2) Licensee shall pay assessments levied on the pumping of said ground waters by the Water Replenishment District of Southern California. (3) Licensee shall notify the District and the Watermaster that said pumping was done pursuant to this license and provide the Watermaster with a copy of this document. (4) Licensee shall note, in any recording of water production for the period of agreement, that said pumping was done pursuant to this license. (5) Licensee's Adjudicated Right (shall) (shall not) be increased by the amount hereby leased when computing carryover or allowable overextraction as provided by Paragraph V(1) in said Judgment. THE JOHN DOE COMPANY warrants that it has acre-feet of Adjudicated Right and that it has not pumped and will not pump or permit or license any other person to pump any part of said acre-feet during the period of July 1, 20 through June 30, 20	Dated: THE JOHN DOE COMPANY JOHN SMITH By By Title Title
Dated:	

SUCCESSION OF ADJUDICATED RIGHTS IN WEST COAST BASIN-JUNE 2008

SUCCESSION OF ADJUDICATED RIGHTS IN WEST COAST BASIN-JUNE 2008

BAGIN-OCIVE 2000			DAOIN-00NL 2000		
ABC NURSERY, INC					
SUCCESSOR TO JENKINS, HARRY C	1.80				
SUCCESSOR TO TITLE, SIDNEY R AND CHARLOTTE W	13.60		BOISE CASCADE BUILDING CO		
SUCCESSOR TO VERBURG, WILLIAM AND	6.70		SUCCESSOR IN PART TO JOUGHIN TORRANCE	16.92	
CLARA B	0.00		RANCH	40.00	
SUCCESSOR IN PART TO UNITED CALIFORNIA BANK	2.00		SOLD TO INGLEWOOD, CITY OF TOTAL	-16.92	0.00
TOTAL		24.10	BOARD OF RETIREMENT-LOS ANGELES CO EMPL RET	rsys	0.00
ABELL, FRANK	1.80		SECOND WEST COAST BASIN JUDGMENT		
SOLD TO CITY OF INGLEWOOD TOTAL	-1.80	0.00	(NOW KNOWN AS LOS ANGELES COUNTY WESTER BRANDSMA, MAYNARD	RN AVE GOLF)	
ALCAST FOUNDRY, ET AL	7.20	0.00	SUCCESSOR IN PART TO ESTATE OF JOHN	11.80	
SOLD TO CITY OF TORRANCE	-7.20		GRANT		
TOTAL ALLIED CHEMICAL CORP		0.00	SOLD TO HILLSIDE MEMORIAL PARK TOTAL	-11.80	0.00
(SEE INDUSTRIAL CHEMICAL DIVISION, ALLIED CHE	MICAL CORP)		BURKE, W F AND LOIS PRICE	9.50	0.00
ALLIED CORP			SOLD TO HS SCOTT	-9.50	
(FORMERLY: ALLIED CHEMICAL CORP)	0.0551051)		TOTAL		0.00
(NOW KNOWN AS ALLIED-SIGNAL, INC [EL SEGUNDO ALLIED-SIGNAL, INC (TORRANCE OFFICE)	O OFFICEJ)		CBS INC FORMERLY COLUMBIA BROADCASTING SYS	18.50	
SUCCESSOR TO GARRETT CORP, THE	22.50	22.50	INC	10.50	
ALLIED-SIGNAL, INC (EL SEGUNDO OFFICE)			SOLD TO MORAN, RONALD E	-9.00	
(FORMERLY: ALLIED CORP (MERGED WITH HONEYWELL INTERNATIONAL,	255.00 -255.00		TOTAL CALIFORNIA, STATE OF		9.50
INC AND NAME CHANGED TO HONEYWELL	-233.00		SUCCESSOR TO ROBERT L FULLILOVE	1.00	
INTERNATIONAL, INC)			SUCCESSOR TO JOE MONIZ JR	2.20	
TOTAL ALWAG, HILARIO S AND EMMA		0.00	SUCCESSOR IN PART TO KELLY PIPE CO SUCCESSOR IN PART TO FLAVIO RODRIGUEZ	16.30 4.00	
SUCCESSOR TO T C NAVARRO	53.90		SUCCESSOR IN PART TO PLAVIO RODRIGUEZ SUCCESSOR IN PART TO A H SMITH (SAM	2.60	
SUCCESSOR TO PEGGY SWICK	5.50		SURBER AND FREDA SMITH)	2.00	
SOLD TO TORRANCE UNIFIED SCHOOL	-59.40		SOLD TO SPARKLETTS DRINKING WATER	-26.10	
DISTRICT TOTAL		0.00	CORP TOTAL		0.00
AMERICAN PLANT GROWERS, INC		0.00	CALIFORNIA WATER SERVICE CO	3,071.00	0.00
SECOND WEST COAST BASIN JUDGMENT	2.60		SUCCESSOR TO PALOS VERDES WATER CO	999.00	
SUCCESSOR TO BEN CLUFF DAIRY SOLD TO SUNRISE GROWERS, INC	7.40 -10.00		TOTAL CALIFORNIA WATER SERVICE CO (DOMINGUEZ)		4,070.00
SUCCESSOR TO SUNRISE GROWERS, INC	10.00		DOMINGUEZ WATER CO MERGED WITH AND	10,162.45	
SOLD TO VUKELICH MIKE, JR.	-10.00		INTO CALIFORNIA WATER SERVICE CO,	, -	
TOTAL	00.50	0.00	WATERMASTER ACCOUNT KNOWN AS		
ANDERSON, REMBERT C SOLD TO SPARKLETTS DRINKING WATER	80.50 -80.50		CALIFORNIA WATER SERVICE CO (DOMINGUEZ)		
CORP	00.00		SUCCESSOR TO HONEYWELL INTERNATIONAL	255.00	
TOTAL		0.00	INC		10 117 15
ASAHI FANCY KOI, INC SUCCESSOR IN PART TO JAKE ENGELSMA	2.00	2.00	TOTAL CARSON ESTATE CO	130.00	<u>10,417.45</u>
ASSOCIATED SOUTHERN INVESTMENT CO	2.00	2.00	SOLD TO DOMINGUEZ WATER CORP	-130.00	
(FORMERLY EDISON SECURITIES CO)	46.70		TOTAL		0.00
SOLD TO SOUTHERN CALIFORNIA EDISON CO TOTAL	-46.70	0.00	CARSON-HARBOR VILLAGE MOBILE HOME PARK SUCCESSOR TO ETCHEMENDY, CAROLINE,	8.20	8.20
ATLANTIC RICHFIELD CO		0.00	ESTATE OF	0.20	0.20
(FORMERLY RICHFIELD OIL CO)	4,428.00		CARSON-MADRONA CO		
SUCCESSOR TO MANVILLE SALES CORP TOTAL	881.00	E 200 00	SUCCESSOR TO CHANSLOR-WESTERN OIL AND DEVELOP CO	104.00	104.00
AUTOMATION INDUSTRIES, INC-HARRIS TUBE		<u>5,309.00</u>	CENTURY BUILDERS		
SUCCESSOR TO HARRIS TUBE, INC	0.70	0.70	SUCCESSOR TO UNION NURSERY, INC	4.70	<u>4.70</u>
BALLMAN, ROSEMARY N	7.00		CHANDLERS PALOS VERDES SAND AND GRAVEL CO		
SOLD TO UNITED CALIFORNIA BANK TOTAL	-7.00	0.00	SUCCESSOR TO SOUTHWESTERN PORTLAND CEMENT CO	15.00	
BANK OF AMERICA NATIONAL TRUST AND	0.10	0.00	SECOND WEST COAST BASIN JUDGMENT	95.20	
SAVINGS ASSOCIATION (TRUST BI-51)	0.40		SUCCESSOR TO TORRANCE SAND AND	184.00	
RELEASED TO MICHAEL L ROCKWELL TOTAL	-0.10	0.00	GRAVEL CORP TOTAL		294.20
BARCLAY HOLLANDER CORP		0.00	CHANSLOR-WESTERN OIL AND DEVELOPMENT	104.00	234.20
(FORMERLY BARCLAY HOLLANDER CURCI INC)			CO		
SUCCESSOR IN PART TO JOUGHIN TORRANCE RANCH	3.33		(FORMERLY CHANSLOR-CANFIELD MIDWAY OIL CO SOLD TO CARSON-MADRONA CO)) -104.00	
SOLD TO TORRANCE, CITY OF	-3.33		TOTAL	-104.00	0.00
TOTAL		0.00	CHEMICALS CO OF ALLIED CORP		
BARCLAY HOLLANDER CURCI INC			(FORMERLY INDUSTRIAL CHEMICAL DIVISION, ALL	IED CHEMICA	L CORP)
(NOW KNOWN AS BARCLAY HOLLANDER CORP) BARCLAY, RICHARD AND R A WATT			(NOW KNOWN AS ALLIED CORP) CHEVRON USA INC	4,541.70	
SUCCESSORS TO EMMA J OSBORN	32.66		(FORMERLY STANDARD OIL CO OF CALIFORNIA)	4,041.70	
SUCCESSORS IN PART TO ISABELA J GRANZ	13.55		SUBJECT TO LONG TERM LEASE FROM	59.60	
ESTATE SUCCESSORS IN PART TO GEORGE R	13.75		ISABELLA GRANZ PER JUDGEMENT TOTAL		4,601.30
MURDOCK	13.73		CHRISTIE, CLEM, DON C FOHL AND LEON	0.02	-1,001.00
	-59.96		LARSON		
SOLD TO CITY OF TORRANCE		0.00	(TRUSTEES OF WILMINGTON CEMETERY ASSOC)	-0.02	
TOTAL	0.00	0.00			
TOTAL BAUMAN, GUS A	0.00	0.00	ABANDONED WATER RIGHT TOTAL	0.02	0.00
TOTAL BAUMAN, GUS A TRANSFERRED TO PALOS VERDES BEGONIA FARM BEGO CORPORATION	1 4.10	0.00	TOTAL CHURCHILL DOWNS CALIFORNIA CO		0.00
TOTAL BAUMAN, GUS A TRANSFERRED TO PALOS VERDES BEGONIA FARM BEGO CORPORATION SOLD TO ESTATE OF GOLDA DELANEY	1		TOTAL CHURCHILL DOWNS CALIFORNIA CO SUCCESSOR TO HOLLYWOOD PARK	282.00	0.00
TOTAL BAUMAN, GUS A TRANSFERRED TO PALOS VERDES BEGONIA FARM BEGO CORPORATION SOLD TO ESTATE OF GOLDA DELANEY TOTAL	4.10 -4.10	0.00	TOTAL CHURCHILL DOWNS CALIFORNIA CO SUCCESSOR TO HOLLYWOOD PARK OPERATING CO	282.00	0.00
TOTAL BAUMAN, GUS A TRANSFERRED TO PALOS VERDES BEGONIA FARM BEGO CORPORATION SOLD TO ESTATE OF GOLDA DELANEY	1 4.10		TOTAL CHURCHILL DOWNS CALIFORNIA CO SUCCESSOR TO HOLLYWOOD PARK		0.00
TOTAL BAUMAN, GUS A TRANSFERRED TO PALOS VERDES BEGONIA FARM BEGO CORPORATION SOLD TO ESTATE OF GOLDA DELANEY TOTAL BELVIDERE MUTUAL WATER CO SOLD TO CITY OF TORRANCE TOTAL	4.10 -4.10 33.40		TOTAL CHURCHILL DOWNS CALIFORNIA CO SUCCESSOR TO HOLLYWOOD PARK OPERATING CO SOLD TO HOLLYWOOD PARK LAND COMPANY, LLC TOTAL	282.00	0.00
TOTAL BAUMAN, GUS A TRANSFERRED TO PALOS VERDES BEGONIA FARM BEGO CORPORATION SOLD TO ESTATE OF GOLDA DELANEY TOTAL BELVIDERE MUTUAL WATER CO SOLD TO CITY OF TORRANCE TOTAL BLACK, DANA	4.10 -4.10 33.40 -33.40	0.00	TOTAL CHURCHILL DOWNS CALIFORNIA CO SUCCESSOR TO HOLLYWOOD PARK OPERATING CO SOLD TO HOLLYWOOD PARK LAND COMPANY, LLC TOTAL CLUFF, BEN DAIRY	282.00 -282.00	
TOTAL BAUMAN, GUS A TRANSFERRED TO PALOS VERDES BEGONIA FARM BEGO CORPORATION SOLD TO ESTATE OF GOLDA DELANEY TOTAL BELVIDERE MUTUAL WATER CO SOLD TO CITY OF TORRANCE TOTAL	4.10 -4.10 33.40	0.00	TOTAL CHURCHILL DOWNS CALIFORNIA CO SUCCESSOR TO HOLLYWOOD PARK OPERATING CO SOLD TO HOLLYWOOD PARK LAND COMPANY, LLC TOTAL	282.00	

SUCCESSION OF ADJUDICATED RIGHTS IN WEST COAST SUCCESSION OF ADJUDICATED RIGHTS IN WEST COAST **BASIN-JUNE 2008 BASIN-JUNE 2008** TOTAL 0.00 SOLD TO CARSON-HARBOR VILLAGE MOBILE -8.20 HOME PARK TOTAL 0.00 EVERGREEN AMERICA CORP SUCCESSOR TO POTHOS CORP COAST FOREST PRODUCTS SUCCESSOR TO SOUTHWEST STEEL ROLLING 3 40 5.40 5.40 EWING, CARMELITA ROSECRANS SOLD TO SOUTHERN CALIFORNIA WATER CO 91.30 SOLD TO GEORGIA-PACIFIC CORP -3.40 -91.30 TOTAL 0.00 0.00 COASTLINE CHURCH OF CHRIST SUCCESSOR TO LERMENS, EVELYN EWING, NED ET AL SUCCESSOR IN PART TO ISABEL J GRANZ 0.70 6.50 0.70 COLLISTER, CAMERON SUCCESSOR TO JOUGHIN TORRANCE RANCH ESTATE SOLD TO R A WATT, INC 136.82 -6.50QUITCLAIMED TO NORMANDIE PARK -136.82 TOTAL 0.00 FLESH, LESLIE R AND ANDOR PASTERNAK, ET AL SUCCESSORS TO ALFRED D AND RUTH 0.00 COLUMBIA BROADCASTING SYSTEM, INC 3.50 (NOW KNOWN AS CBS INC) CONOCOPHILLIPS COMPANY SUCCESSOR TO TOSCO CORPORATION COST, EDWARD AND EMILY SOLD TO BEN CLUFF DAIRY SEABACK SOLD TO STANLEY C LAGERLOF -3.50 6,170.00 6,170.00 TOTAL 0.00 FLETCHER OIL AND REFINING CO (FORMERLY FLETCHER OIL CO) 7.40 -7.40 86.30 TOTAL 0.00 SUCCESSOR TO FLETCHER, ROBERT G ET AL CURTIS, OWEN W SOLD TO WESTERN WATER CO 3.80 -90.00 SOLD TO SOUTHERN CALIFORNIA WATER CO 0.00 -3.44FLETCHER, ROBERT G, DANIEL S, AND WILFRED O SUCCESSOR TO FRED A JUNGQUIST SOLD TO FLETCHER OIL AND REFINING CO TOTAL 0.36 DEL AMO ESTATE CO 121.00 3.70 SOLD TO DOMINGUEZ WATER CORP -121.00 TOTAL 0.00 TOTAL 0.00 DELANEY, GOLDA, ESTATE OF (FORMERLY ARTHUR J DELANEY) SUCCESSOR TO BEGO CORP FUJIMOTO, SAMUEL R (FORMERLY KNOWN AS FUJIMOTO, SAMUEL R AND RAYMOND S) SUCCESSOR IN PART TO H J AND DAISY 20.00 4.10 4.10 DENNIS, ESTHER M SHEETS (FORMERLY ESTHER M SHEETS) SOLD TO TORRANCE, CITY OF SOLD TO FUJIMOTO, SAMUEL R, STEVEN T AND JON T JOINT TENANTS 5.50 -20.00 -5.50TOTAL DESSER ENTERPRISES, INC. SECOND WEST COAST BASIN JUDGMENT 0.00 0.00 FUJIMOTO, SAMUEL R AND RAYMOND S (SEE FUJIMOTO, SAMUEL R FUJIMOTO, SAMUEL R, STEVEN T AND JON K, JOINT TENANTS SUCESSOR TO FUJIMOTO, SAMUEL R 20. 0.00 0.00 SOLD TO MYRON Z. CHLAVIN AND NETTIE DESSER TRUST AND JHD PROPERTIES, LLC 20.00 -0.000.00 20.00 DOMINGUEZ ESTATE CO 254.00 FULLILOVE, ROBERT L SOLD TO DOMINGUEZ WATER CORP -254.00 SOLD TO STATE OF CALIFORNIA TOTAL -1.00 TOTAL 0.00 0.00 DOMINGUEZ WATER CORP FUTURA INDUSTRIES, INC (NOW KNOWN AS DOMINGUEZ WATER CO) DOMINGUEZ WATER CO SUCCESSOR TO SPANISH AMERICAN 44.40 9,477.80 MININGUEZ WATER CO (FORMERLY KNOWN AS DOMINGUEZ WATER CORP) SUCCESSOR TO CARSON ESTATE CO SUCCESSOR TO DEL AMO ESTATE CO SUCCESSOR TO DOMINGUEZ ESTATE CO SUCCESSOR TO DON WILSON BUILDERS SOLD TO KAUFMAN, LEO AND SHELDON BAER -44.40 130.00 TOTAL 0.00 GARRETT CORP, THE SUCCESSOR TO SHINODA BROTHERS INC TRANSFERRED TO ALLIED-SIGNAL INC 121.00 254.00 22.50 32.60 -22.50 SUCCESSOR TO DON WILSON BUILDERS SUCCESSOR TO HEYDENBECK, JEANETTE R SUCCESSOR TO NAKANO, KIKUNO, ET AL SUCCESSOR IN PART TO H J EARLY SUCCESSOR IN PART TO R A WATT, INC SOLD IN PART TO WATSON LAND CO SUCCESSOR TO THORPE, GREGORY DOMINGUEZ WATER CO MERGED WITH AND INTO CALIFORNIA WATER SERVICE CO, WATERMASTER ACCOUNT KNOWN AS 0.70 (TORRANCE OFFICE) 19.30 TOTAL 0.00 GATX TANK STORAGE TERMINALS CORP SUCCESSOR TO PHILLIPS PETROLEUM CO SOLD TO KINDER MORGAN LIQUIDS 91.00 61.85 167.00 -37.60 -167.00 TERMINALS, LLC. 11.80 -10.162.45 0.00 TOTAL GEORGIA-PACIFIC CORP SUCCESSOR TO COAST FOREST PRODUCTS SOLD TO INGLEWOOD, CITY OF WATERMASTER ACCOUNT KNOWN AS CALIFORNIA WATER SERVICE CO 3.40 -3.40(DOMINGUEZ) 0.00 GERAHUE LAND CO 0.00 TOTAL DON WILSON BUILDERS SUCCESSOR AND ASSIGNEE FOR A S 11.90 SUCCESSORS TO KASUO, ISAMU, AND YOSHIKI R KITA JOHNSTON DRILL CO ABANDONED WATER RIGHT 32.60 -11.90SOLD TO DOMINGUEZ WATER CORP -32.60 0.00 GILLINGHAM, FLORENCE R, ET AL TOTAL 0.00 2.40 2.40 DOUGLAS AIRCRAFT CO, INC GOLDEN STATE WATER COMPANY SUCCESSOR TO SOUTHERN CALIFORNIA WATER COMPANY (NAME CHANGE) (SEE MCDONNELL DOUGLAS CORP) EARLY, H J AND DAISY 111.00 7.502.24 7,502.24 SOLD TO DOMINGUEZ WATER CORP -91.00 GONZALES, FELIPE AND GABRIELA SOLD TO SAMUEL R AND RAYMOND S -20.00 (NOW KNOWN AS GONZALES, GABRIELA AND MARIA R) GONZALES, GABRIELA AND MARIA R **FUJIMOTO** (FORMERLY GONZALES, FELIPE AND 0.00 34.30 EDISON SECURITIES CO GABRIELA) (NOW KNOWN AS ASSOCIATED SOUTHERN INVESTMENT CO) SOLD TO TORRANCE, CITY OF -34.30 EL SEGUNDO, CITY OF ENGELSMA, JAKE 953.0Ó 953.00 TOTAL GRAND LAND CO 0.00 SUCCESSOR TO WILBUR HORNSTRA SOLD TO ASAHI FANCY KOI, INC TRANSFERRED TO SUSAN ENGELSMA, SUCCESSOR IN PART TO SMITH, A H, ET AL ABANDONED WATER RIGHTS 1961-62 14.10 5.70 -2.00 -5.70 -12.10 0.00 TRUSTEE ET AL TOTAL GRANT, JOHN, ESTATE OF APPORTIONED IN PART TO BLACK, DANA 59.00 0.00 -11.80ENGELSMA, SUSAN; TRUSTEE OF THE SUSAN ENGELSMA TRUST APPORTIONED IN PART TO BRANDSMA, -11.80 TRANSFERRED FROM JAKE ENGLESMA EQUILON ENTERPRISES, LLC 12.10 MAYNARD APPORTIONED IN PART TO HONOLD, KRISTIN -11.80 SUCCESSOR TO TEXACO REFINING AND MARKETING, INC BRANDSMA APPORTIONED IN PART TO THORPE, 3,432.00 -11.80 SOLD TO SHELL OIL PRODUCTS US -3,432.00 GREGORY APPORTIONED IN PART TO THORPE, 0.00 -11.80 TERRENCE ETCHEMENDY, CAROLINE, ESTATE OF 8.20

SUCCESSION OF ADJUDICATED RIGHTS IN WEST COAST BASIN-JUNE 2008

SUCCESSION OF ADJUDICATED RIGHTS IN WEST COAST BASIN-JUNE 2008

BAOIN-JOINE 2000			BAOIN-OUNL 2000		
TOTAL		0.00	TOTAL		4,449.89
GRANZ, ISABELA J	380.00		INOSE ET AL		
PARTITIONED TO HEIRS:			(KEN K INOSE, KAY K INOSE, KIYOKO YOSHIYAMA,		
ISABELA J GRANZ ESTATE	-33.80 -212.42		K INOSE AND DAVID T NAKATANI, TRUSTEE OF THI	E INOSE CHILD	REN
JOUGHIN TORRANCE RANCH GEORGE R MURDOCK	-212.42 -15.12		TRUST U/D/T DATE 11/1/78) (FORMERLY INOSE, KENICHI)		
EMMA J OSBORN	-32.66		SUCCESSOR TO HUNT, DONALD G	1.90	
SUBJECT TO LONG TERM LEASE TO:	-59.60		SUCCESSOR TO THAXTER, RALPH AND LOIS A	3.50	
STANDARD OIL CO OF CALIF			LENOIR		
SUPERIOR OIL CO	-26.40	0.00	SOLD TO POTHOS CORP	-5.40	0.00
TOTAL GRANZ, ISABELA J, ESTATE OF		0.00	TOTAL INOSE, KENICHI		0.00
SUCCESSOR IN PART TO ISABELA J GRANZ	33.80		(NOW KNOWN AS INOSE ET AL)		
SOLD IN PART TO RICHARD BARCLAY AND R A	-13.55		JENKINS, HARRY C		
WATT			SUCCESSOR TO H L PERRY	1.80	
SOLD IN PART TO NED EWING, ET AL	-6.50		SOLD TO ABC NURSERY, INC TOTAL	-1.80	0.00
SOLD IN PART TO R A WATT, INC TOTAL	-13.75	0.00	JOHNS-MANVILLE PRODUCTS CORP		0.00
HARRIS, R AND L		0.00	(SEE JOHNS-MANVILLE SALES CORP)		
SUCCESSOR TO LAWRENCE I LISTON	0.70		JOHNS-MANVILLE SALES CORP		
DISCLAIMED WATER RIGHT	-0.70		(FORMERLY: JOHNS-MANVILLE PRODUCTS CORP I	MANVILLE SER	VICE
TOTAL HARRIS TUBE, INC		0.00	CORP) (NOW KNOWN AS MANVILLE SALES CORP)		
SUCCESSOR IN PART TO B ROBINSON AND	0.70		TOTAL		0.00
ASSOCIATES	00		JOHNSTON, A S, DRILLING CO	11.90	0.00
TRANSFERRED TO AUTOMATION IND INC-	-0.70		ASSIGNED TO GERAHUE LAND CO	-11.90	
HARRIS TUBE			TOTAL		0.00
TOTAL	1,882.00	0.00 1,882.00	JONES, ANNA MAE SOLD TO CITY OF TORRANCE	50.20 -50.20	
HAWTHORNE, CITY OF HENDERSON, BEATRICE M	1,862.00	1,002.00	TOTAL	-30.20	0.00
ABANDONED WATER RIGHT	-1.30		JOUGHIN TORRANCE RANCH		0.00
TOTAL		0.00	SUCCESSOR IN PART TO ISABELA J GRANZ	212.42	
HEYDENBECK, JEANETTE R			SOLD IN PART TO BARCLAY HOLLANDER	-3.33	
(FORMERLY JEANETTE R REIFSNYDER) SOLD TO DOMINGUEZ WATER CORP	0.70 -0.70		CURCI INC SOLD IN PART TO BOISE CASCADE BUILDING	-16.92	
TOTAL	-0.70	0.00	CO	-10.92	
HILLSIDE MEMORIAL PARK	16.70	0.00	SOLD IN PART TO COLLISTER, CAMERON	-136.82	
SUCCESSOR TO SANTA FE LAND	39.50		SOLD IN PART TO R A WATT, INC	-55.35	
IMPROVEMENT CO			TOTAL		0.00
SUCCESSOR TO SIGMUND S AND LIONEL S HOCKWALD	12.50		JUNGQUIST, FRED A	3.70	
SUCCESSOR TO THORPE, TERRENCE	11.80		(FORMERLY KATHERINE P WOODMAN) SOLD TO ROBERT G FLETCHER ET AL	-3.70 -3.70	
SUCCESSOR TO BRANDSMA, MAYNARD	11.80		TOTAL	0.70	0.00
TOTAL		92.30	KAHLERT, ET AL		
HOCKWALD, SIGMUND S AND LIONEL S	12.50		AND SUCCESSOR IN PART TO KELLY PIPE CO	18.90	
SOLD TO HILLSIDE MEMORIAL PARK TOTAL	-12.50	0.00	SOLD TO SPARKLETTS DRINKING WATER CORP	-18.90	
HOLLYWOOD PARK INC		0.00	TOTAL		0.00
(FORMERLY HOLLYWOOD TURF CLUB)			KAUFMAN, LEO AND SHELDON BAER		0.00
(NOW KNOWN AS HOLLYWOOD PARK OPERATIN	G CO)		SUCCESSOR TO FUTURA INDUSTRIES INC	44.40	
HOLLYWOOD PARK LAND COMPANY,LLC			SOLD TO CITY OF INGLEWOOD	-44.40	
SUCCESSOR TO CHURCHILL DOWNS	282.00	<u>282.00</u>	TOTAL KELLY PIPE CO	40.00	0.00
CALIFORNIA COMPANY HOLLYWOOD PARK OPERATING CO			SOLD IN PART TO STATE OF CALIFORNIA	49.00 -16.30	
(FORMERLY HOLLYWOOD PARK INC)	282.00		SOLD IN PART TO KAHLERT, ET AL	-18.90	
SOLD TO CHURCHILL DOWNS CALIFORNIA CO	-282.00		SOLD IN PART TO SPARKLETTS DRINKING	-13.80	
TOTAL		0.00	WATER CORP		
HOLLYWOOD TURF CLUB			TOTAL		0.00
(NOW KNOWN AS HOLLYWOOD PARK INC) HONEYWELL INTERNATIONAL INC			KINDER MORGAN LIQUIDS TERMINALS, LLC. SUCCESSOR TO GATX TANK STORAGE	167.00	167.00
MERGED WITH ALLIED-SIGNAL INC (EL	255.00		TERMINALS CORP.	107.00	107.00
SEGUNDO OFFICE) AND THE CORP NAME			KITA, ISAMU, KASUO, AND YOSHIKI R	32.60	
CHANGED TO HONEYWELL INTERNATIONAL			SOLD TO DON WILSON BUILDERS	-32.60	
INC	255.00		TOTAL	0.50	0.00
SOLD TO CALIFORNIA WATER SERVICE CO (DOMINGUEZ)	-255.00		KURTZ, GLADYS SOLD TO SPARKLETTS DRINKING WATER	3.50 -3.50	
TOTAL		0.00	CORP	-3.30	
HONOLD, KRISTIN BRANDSMA		3.30	TOTAL		0.00
SUCCESSOR IN PART TO ESTATE OF JOHN	11.80	<u>11.80</u>	LAGERLOF, STANLEY C		
GRANT	44.40		SUCCESSOR TO LESLIE R FLESCH AND	3.50	
HORNSTRA, WILBUR SOLD TO JAKE ENGELSMA	14.10 -14.10		ANDOR PASTERNAK, ET AL SOLD TO SHELL OIL CO	-3.50	
TOTAL	-14.10	0.00	TOTAL	-3.50	0.00
HUGHES AIRCRAFT	0.00	0.00	LAWLER, JAMES K	3.10	0.00
(SEE 1981 JUDGMENT ORDER)			SOLD TO B ROBINSON AND ASSOC	-3.10	
HUNT, DONALD G			TOTAL		0.00
SUCCESSOR TO JAMES SCANDA SOLD TO KENICHI INOSE	1.90 -1.90		LERMENS, EVELYN (FORMERLY LERMENS, ALFRED)	0.70	
TOTAL	-1.90	0.00	SOLD TO COASTLINE CHURCH OF CHRIST	-0.70	
INDUSTRIAL CHEMICAL DIVISION, ALLIED CHEMICAL	CORP	3.30	TOTAL	50	0.00
(FORMERLY ALLIED CHEMICAL CORP, GEN CHEM			LEUZINGER, EMMA L	1.40	1.40
(NOW KNOWN AS ALLIED CORP)	4.0		LISTON, LAWRENCE	0.70	
INGLEWOOD, CITY OF SUCCESSOR TO ABELL, FRANK	4,382.00 1.80		SOLD TO R AND L HARRIS TOTAL	-0.70	0.00
SUCCESSOR TO ABELL, FRANK SUCCESSOR TO BOISE CASCADE BUILDING	16.92		LITTLE, WILLIAM		0.00
CO	10.02		SUCCESSOR TO ROCKWELL, MICHAEL	0.10	
SUCCESSOR TO GEORGIA-PACIFIC CORP	3.40		SOLD TO WATT INDUSTRIAL PROPERTIES	-0.10	
SUCCESSOR TO KAUFMAN, LEO AND	44.40		TOTAL	4 050 00	0.00
SHELDON BAER	1 27		LOMITA, CITY OF WATER SYSTEM (WWD 13) (FORMERLY LOS ANGELES COUNTY WATERWORK	1,352.00	1,352.00
SUCCESSOR IN PART TO GEORGE R MURDOCK	1.37		LONG BEACH, CITY OF	0.70	0.70 0.70
				3 0	<u>5 5</u>

SUCCESSION OF ADJUDICATED RIGHTS IN WEST COAST BASIN-JUNE 2008

SUCCESSION OF ADJUDICATED RIGHTS IN WEST COAST BASIN-JUNE 2008

LOPES, FRANK	3.70	3.70	AND JHD PROPERTIES, LLC		
LOS ANGELES, CITY OF	1,503.00	1,503.00	SUCCESSOR TO DESSER ENTERPRISES, INC.	0.00	0.00
LOS ANGELES COUNTY-ALONDRA PARK SUCCESSOR TO LOS ANGELES COUNTY	28.70 39.00		NAKANO, KIKUNO, ET AL SOLD TO DOMINGUEZ WATER CORP	19.30 -19.30	
FLOOD CONTROL DIST	07.70		TOTAL	50.00	0.00
MERGED WITH LOS ANGELES COUNTY CHESTER L. WASHINGTON GOLF COURSE	-67.70		NAVARRO, T C SOLD TO HILARIO S AND EMMA ALWAG	53.90 -53.90	
UNDER NEW NAME "LOS ANGELES COUNTY			TOTAL		0.00
RECREATION FACILITIES" TOTAL		0.00	NORAIR, A DIVISION OF NORTHROP CORP (FORMERLY KNOWN AS NORTHROP AIRCRAFT, INC)		
LOS ANGELES COUNTY CHESTER L WASHINGTON G		0.00	(NOW KNOWN AS NORTHROP CORP)		
(FORMERLY LOS ANGELES COUNTY WESTERN AVENUE GOLF COURSE)	296.00		NORMANDIE PARK SUCCESSOR TO COLLISTER, CAMERON	136.82	
MERGED WITH LOS ANGELES COUNTY	-296.00		SOLD TO CITY OF TORRANCE	-136.82	
ALONDRA PARK UNDER NEW NAME "LOS ANGELES COUNTY RECREATION FACILITIES"			TOTAL NORTHROP CORP		0.00
TOTAL		0.00	(FORMERLY KNOWN AS NORAIR, A DIV OF	38.15	<u>38.15</u>
LOS ANGELES COUNTY FLOOD CONTROL DISTRICT	37.60		NORTHROP CORP) NOZAKI, SUMIKICHI		
SUCCESSOR IN PART TO A H SMITH, ET AL	1.40		SUCCESSOR IN PART TO MORI, ROY H AND	2.00	
SOLD TO LOS ANGELES COUNTY - ALONDRA PARK	-39.00		KENJI SUCCESSOR IN PART TO UNITED CALIFORNIA	5.00	
TOTAL		0.00	BANK	3.00	
LOS ANGELES COUNTY RECREATION FACILITIES			TOTAL OSBORN, EMMA J		7.00
MERGER OF LOS ANGELES COUNTY ALONDRA PARK, AND	67.70		SUCCESSOR IN PART TO ISABELA J GRANZ	32.66	
LOS ANGELES COUNTY CHESTER L.	200.00		SOLD TO R BARCLAY AND R A WATT TOTAL	-32.66	0.00
WASHINGTON GOLF COURSE TOTAL	296.00		OTANI, CHISATO	0.00	0.00 <u>0.00</u>
LOS ANGELES COUNTY SANITATION DIST NO 2	400.00	363.70	PACIFIC CREST CEMETERY CO	17.70	<u> </u>
LOS ANGELES COUNTY WATERWORKS DISTRICT N	102.00 O 13	<u>102.00</u>	SUCCESSOR TO H S SCOTT SUCCESSOR TO WADA, KAORU AND SATORU	9.50 12.20	
(NOW KNOWN AS LOMITA, CITY OF WATER SYST	EM WWD 13)		TOTAL		39.40
LOS ANGELES COUNTY WATERWORKS DISTRICT NO 22	551.00		PALOS VERDES BEGONIA FARM SUCCESSOR TO GUS A BAUMAN	0.00	0.00
SOLD TO SOUTHERN CALIF WATER CO	-551.00		PALOS VERDES WATER CO	999.00	0.00
TOTAL LOS ANGELES COUNTY WESTERN AVE GOLF COUR:	SE	0.00	SOLD TO CALIFORNIA WATER SERVICE CO	-999.00	0.00
(FORMERLY BOARD OF RETIREMENT OF THE LOS		JNTY	PARK WATER CO	160.00	0.00
EMPLOYEES RETIREMENT SYSTEM) (NOW KNOWN AS LOS ANGELES CHESTER L WAS	SH GOLF)		SOLD TO SOUTHERN CALIFORNIA WATER TOTAL	-160.00	0.00
LOYOLA MARYMOUNT UNIVERSITY	,		PARKE, ZORAIDA	1.80	0.00
(FORMERLY LOYOLA UNIVERSITY OF LOS ANGELES)	48.10	<u>48.10</u>	SOLD TO H L PERRY TOTAL	-1.80	0.00
MANHATTAN BEACH, CITY OF	1,131.20	1,131.20	PASCHKE, WILLIAM JOSEPH	0.02	0.00
MANVILLE SALES CORP (FORMERLY: JOHNS-MANVILLE SALES CORP JOH	881.00 INS-MANVII I F F	PRODUCTS	ABANDONED WATER RIGHT TOTAL	-0.02	0.00
CORP MANVILLE SERVICE)			PERRY, H L		0.00
SOLD TO ATLANTIC RICHFIELD CO TOTAL	-881.00	0.00	SUCCESSOR TO ZORAIDA PARKE SOLD TO HARRY C JENKINS	1.80 -1.80	
MANVILLE SERVICE CORP		0.00	TOTAL	-1.00	0.00
(SEE JOHNS-MANVILLE SALES CORP) MARTIN BROTHERS BOX CO, INC	3.40		PHILLIPS PETROLEUM CO (FORMERLY TIDEWATER OIL CO)	167.00	
SOLD TO SOUTHWEST STEEL ROLLING MILLS	-3.40		SOLD TO GATX TANK STORAGE TERM CORP	-167.00	
TOTAL MAYFLOWER NURSERIES	0.00	0.00 <u>0.00</u>	TOTAL POTHOS CORP		0.00
(HERBERT SAKAYE FUKUWAI, DBA)		0.00	SUCCESSOR TO INOSE ET AL	5.40	
MCCANDLESS, JAMES SOLD TO SPARKLETTS DRINKING WATER	6.70 -6.70		SOLD TO EVERGREEN AMERICA CORP TOTAL	-5.40	0.00
CORP	-0.70		REHOR, JOSEPHINE P	2.20	2.20
TOTAL MCDONNELL DOUGLAS CORP		0.00	REIFSNYDER, JEANETTE R (NOW KNOWN AS JEANNETTE R HEYDENBECK)		
(FORMERLY DOUGLAS AIRCRAFT, CO INC)			RHÒDIA, INC		
LONG TERM LEASE FROM UNITED STATES NAVY DEPARTMENT	1.70	<u>1.70</u>	SUCCESSOR TO RHONE-POULENC INC RHONE-POULINE BASIC CHEMICAL CO	521.00	<u>521.00</u>
MOBIL OIL CORP			SUCCESSOR TO STAUFFER CHEMICAL CO	521.00	
(FORMERLY SOCONY MOBIL OIL CO) SUCCESSOR TO SUPERIOR OIL CO	2,570.00 26.40		SOLD TO RHONE-POULINE INC TOTAL	-521.00	0.00
TOTAL	20.40	2,596.40	RHONE-POULENC INC		0.00
MONETA MUTUAL WATER CO SOLD TO CITY OF TORRANCE	916.00 -916.00		SUCCESSOR TO RHONE-POULENC, BASIC CHEMICAL CO	521.00	
TOTAL	-910.00	0.00	SOLD TO RHODIA, INC	-521.00	
MONIZ, JOE JR SOLD TO STATE OF CALIFORNIA	2.20 -2.20		TOTAL RICHFIELD OIL CORP		0.00
TOTAL	-2.20	0.00	(NOW KNOWN AS ATLANTIC RICHFIELD CO)		
MORAN, RONALD E SUCCESSOR IN PART TO COLUMBIA	9.00		ROBINSON, B, AND ASSOCIATES SUCCESSOR TO JAMES K LAWLER	3.10	
BROADCASTING SYSTEM, INC			SOLD IN PART TO HARRIS TUBE, INC	-0.70	
SOLD TO CITY OF TORRANCE TOTAL	-9.00	0.00	SOLD IN PART TO SOUTHERN CALIFORNIA WATER CO	-2.40	
<u>MORI, ROY H AND KENJI</u>		0.00	TOTAL		0.00
SECOND WEST COAST BASIN JUDGMENT SOLD TO NOZAKI, SUMIKICHI	5.60		ROCKWELL, MICHAEL L	0.40	
TOTAL	-2.00	3.60	SUCCESSOR TO BANK OF AMERICA NATIONAL TRUST AND SAVINGS ASSOCIATION (TRUST B	0.10	
MURDOCK, GEORGE R	45.40		1-51)	0.40	
SUCCESSOR IN PART TO ISABELA J GRANZ SOLD IN PART TO R BARCLAY AND R A WATT	15.12 -13.75		SOLD TO LITTLE, WILLIAM TOTAL	-0.10	0.00
SOLD IN PART TO CITY OF INGLEWOOD	-1.37	0.00	RODRIGUEZ, FLAVIO	6.10	
TOTAL MYRON Z. CHLAVIN AND NETTIE DESSER TRUST		0.00	SOLD TO STATE OF CALIFORNIA DISCLAIMED WATER RIGHT	-4.00 -2.10	

SUCCESSION OF ADJUDICATED RIGHTS IN WEST COAST SUCCESSION OF ADJUDICATED RIGHTS IN WEST COAST **BASIN-JUNE 2008 BASIN-JUNE 2008** 0.00 SUCCESSOR TO KAHLERT, ET AL 18.90 ROMAN CATHOLIC ARCHBISHOP OF LOS ANGELES (HOLY CROSS CEMETERY) RUFFNER CORP SUCCESSOR TO LOUIS M SEPULVEDA ABANDONED WATER RIGHT SUCCESSOR TO KURTZ, GLADYS SUCCESSOR TO MCCANDLESS, JAMES 72.30 72.30 3.50 6.70 SUCCESSOR TO WECHSLER, B A SUCCESSOR IN PART TO KELLY PIPE CO SOLD TO WESTERN WATER CO 3.10 0.70 13.80 -152.60-0.70TOTAL 0.00 TOTAL 0.00 RYAN AERONAUTICAL CO STANDARD OIL CO OF CALIFORNIA 20.20 (NOW KNOWN AS CHEVRON U S A, INC) STAUFFER CHEMICAL CO SOLD TO RHONE-POULENC BASIC CHEMICALS SOLD TO SOUTHERN CALIFORNIA WATER CO -20.20TOTAL 0.00 521.00 SANTA FE LAND IMPROVEMENT CO 39.50 -521.00 SOLD TO HILLSIDE MEMORIAL PARK -39.50 TOTAL TOTAL 0.00 0.00 SCANDA, JAMES AND GEORGE NASSIN SUNRISE GROWERS, INC 1.90 SOLD TO DONALD G HUNT -1.90SUCCESSOR TO AMERICAN PLANT GROWERS 10.00 TOTAL 0.00 SCHLAEGEL, KEITH W AND OPAL B SOLD TO SIDNEY R AND CHARLOTTE W TITLE SOLD TO AMERICAN PLANT GROWERS, INC 13.60 -10.00 -13.60 TOTAL 0.00 TOTAL 0.00 SUPERIOR OIL CO SCOTT, H S SUBJECT TO LONG TERM LEASE FROM ISABELA J GRANZ 26.40 SUCCESSOR TO W F BURKE AND LOIS PRICE 9.50 QUITCLAIMED TO PACIFIC CREST CEMETERY SOLD TO MOBIL OIL CORP -26.40 -9.50 CO TOTAL 0.00 SWICK, PEGGY TOTAL 0.00 5.50 SEABACK, ALFRED D AND RUTH SOLD TO LESLIE R FLESH AND OR SOLD TO HILARIO AND EMMA ALWAG -5.50 -3.50TOTAL 0.00 PASTERNAK, ET AL TESORO REFINING AND MARKETING COMPANY SUCCESSOR TO SHELL OIL PRODUCTS US TOTAL 0.00 3.432.00 3,432.00 SEPULVEDA, LOUIS M TEXACO, INC 0.70 ACQUIRED BY RUFFNER CORP (NOW KNOWN AS TEXACO REFINING AND -0.70 MARKETING, INC) TEXACO REFINING AND MARKETING, INC (FORMERLY: TEXACO, INC) SOLD TO EQUILON ENTERPRISES, LLC TOTAL 0.00 SHEETS, ESTHER M 3.432.00 (FORMERLY **CLYDE L SHEETS**) (SEE DENNIS, ESTHER M SHEETS) -3.432.00 SHELL OIL CO SUCCESSOR TO LAGERLOF, STANLEY C SOLD IN PART TO UNION OIL CO OF CAL 4,516.00 0.00 THAXTER, RALPH AND LOIS A LENOIR SOLD TO KENICHI INOSE 3.50 -1,974.00 3 50 -3.50SOLD IN PART TO UNION OIL CO OF CAL -1,526.00 TOTAL THORPE, GREGORY 0.00 **TOTAL** 1.019.50 SHELL OIL PRODUCTS US SUCCESSOR IN PART TO ESTATE OF JOHN 11.80 SUCCESSOR TO EQUILON ENTERPRISES, LLC SOLD TO TESORO REFINING AND MARKETING 3,432.00 3432.00 GRANT SOLD TO DOMINGUEZ WATER CORP -11.80 COMPANY TOTAL -3.432.00 0.00 THORPE. TERRENCE TOTAL 0.00 SHINODA BROTHERS, INC SECOND WEST COAST BASIN JUDGMENT SOLD TO GARRETT CORP, THE SUCCESSOR IN PART TO ESTATE OF JOHN 11.80 22.50 **GRANT** SOLD TO HILLSIDE MEMORIAL PARK -22.50 -11.80 0.00 0.00 SMITH, A H,(SAM SURBER AND FREDA SMITH) TIDEWATER OIL CO 9.70 SOLD IN PART TO STATE OF CALIFORNIA (SEE PHILLIPS PETROLEUM CO) -2.60 SOLD IN PART TO GRAND LAND CO -5.70 TITLE, SIDNEY R AND CHARLOTTE W SUCCESSOR TO KEITH W AND OPAL B SOLD IN PART TO L A CO FLOOD CONTROL -1 40 13 60 SCHLAEGE L DISTRICT SOLD TO ABC NURSERY, INC TOTAL 0.00 -13.60 SOCONY MOBIL OIL CO TOTAL 0.00 TORRANCE, CITY OF SUCCESSOR TO BARCLAY HOLLANDER CORP SUCCESSOR TO BARCLAY, RICHARD AND (SEE MOBIL OIL CO) 2,519.00 SOUTHERN CALIFORNIA EDISON CO SUCCESSOR TO ASSOCIATED SOUTHERN 10.40 3.33 46.70 INVESTMENT CO WATT, R A 59 96 SUCCESSOR TO BELVIDERE MUTUAL WATER TOTAL 57.10 33.40 SOUTHERN CALIFORNIA WATER CO 6,265.30 SUCCESSOR TO DENNIS, ESTHER M SHEETS SUCCESSOR TO ALCAST FOUNDRY ET AL SUCCESSOR TO EWING, CARMELITA ROSECRANS 91.30 5.50 7.20 SUCCESSOR TO LOS ANGELES COUNTY WATERWORKS DIST NO 22 SUCCESSOR TO PARK WATER CO 551.00 SUCCESSOR TO GONZALES, GABRIELA AND 34.30 MARIA R SUCCESSOR TO JONES, ANNA MAE 160.00 50.20 SUCCESSOR TO RYAN AERONAUTICAL CO SUCCESSOR TO SOUTHERN PACIFIC CO 20 20 SUCCESSOR TO MONETA WATER CO SUCCESSOR TO MORAN, RONALD E 916.00 166.00 9.00 SUCCESSOR IN PART TO OWEN W CURTIS 3.44 SUCCESSOR TO NORMANDIE PARK 136.82 SUCCESSOR IN PART TO B ROBINSON AND SUCCESSOR TO TORRANCE UNIFIED SCHOOL 2.40 59.40 SUCCESSOR TO UNITED STATES STEEL CORP SUCCESSOR TO WATT, R A, INC SUCCESSOR TO WESTERN WATER SERVICE 242.60 1,791.00 COMPANY 13.75 NAME CHANGE TO GOLDEN STATE WATER TOTAL -7,502.24 5,638.86 TORRANCE SAND AND GRAVEL CORP SUCCESSOR TO WESTON INVESTMENT CO COMPANY TOTAL 0.00 184.00 SOLD TO CHANDLERS PALOS VERDES SAND AND GRAVEL CORP SOUTHERN PACIFIC CO 166.00 -184.00 SOLD TO SO CALIFORNIA WATER CO -166.00 0.00 0.00 TORRANCE UNIFIED SCHOOL DISTRICT SUCCESSOR TO HILARIO S AND EMMA ALWAG SOUTHWEST STEEL ROLLING MILLS SUCCESSOR TO MARTIN BROTHERS BOX CO, 59.40 3.40 SOLD TO CITY OF TORRANCE -59.40 SOLD TO COAST FOREST PRODUCTS -3 40 TOTAL 0.00 TOSCO CORP 0.00 SPANISH AMERICAN INSTITUTE SOLD TO FUTURA INDUSTRIES, INC SUCCESSOR TO UNION OIL CO OF CALIF MERGED INTO CONOCOPHILLIS COMPANY 6,170.00 44.40 -44.40 -6,170.00TOTAL 0.00 0.00 SPARKLETTS DRINKING WATER CORP TUNE, MATES, ET AL SUCCESSOR TO ANDERSON, REMBERT C, ET SUCCESSOR TO JOSEPHINE WATKINSON 80.50 3.10 SOLD TO B A WECHSLER -3.10 SUCCESSOR TO CALIFORNIA, STATE OF 26.10 0.00 TOTAL

West Coast Basin SEPTEMBER 2008

$\frac{\texttt{SUCCESSION OF ADJUDICATED RIGHTS IN WEST COAST}}{\texttt{BASIN-JUNE 2007}}$

UNION NURSERY, INC		
SECOND WEST COAST BASIN JUDGMENT SOLD TO CENTURY BUILDERS	<i>4.70</i> -4.70	
TOTAL UNION OIL CO OF CALIFORNIA	2,670.00	0.00
SUCCESSOR IN PART TO SHELL OIL CO	1,974.00	
SUCCESSOR IN PART TO SHELL OIL CO SOLD TO TOSCO CORP	1,526.00 -6,170.00	
TOTAL	2,	0.00
UNITED CALIFORNIA BANK SUCCESSOR TO BALLMAN, ROSEMARY N	7.00	
SOLD TO A B C NURSERY, INC	-2.00	
SOLD TO NOZAKI, SUMIKICHI TOTAL	-5.00	0.00
UNITED STATES NAVY DEPARTMENT	1.70	0.00
LONG TERM LEASE TO MCDONNELL DOUGLAS CORP PER JUDGEMENT	-1.70	
TOTAL		0.00
UNITED STATES STEEL CORP SOLD TO TORRANCE, CITY OF	1,791.00 -1,791.00	
TOTAL	•	0.00
VERBURG, WILLIAM AND CLARA B SOLD TO ABC NURSERY, INC	6.70 -6.70	
TOTAL		0.00
VUKELICH MIKE, JR. SUCCESSOR TO AMERICAN PLANT	10.00	10.00
GROWERS, INC.		10.00
WADA, KAORU AND SATORU SOLD TO PACIFIC CREST CEMETERY CO	12.20 -12.20	
TOTAL		0.00
WATKINSON, JOSEPHINE SOLD TO MATES TUNE, ET AL	3.10 -3.10	
TOTAL		0.00
WATSON LAND CO SUCCESSOR IN PART TO DOMINGUEZ WATER	42.60 37.60	
CORP	000	
TOTAL WATT INDUSTRIAL PROPERTIES		80.20
SUCCESSOR TO WILLIAM LITTLE	0.10	<u>0.10</u>
WATT, R A, INC SUCCESSOR TO NED EWING, ET AL	6.50	
SUCCESSOR IN PART TO ISABELA J GRANZ	13.75	
ESTATE SUCCESSOR IN PART TO JOUGHIN TORRANCE	55.35	
RANCH		
SOLD TO DOMINGUEZ WATER CORP SOLD TO CITY OF TORRANCE	-61.85 -13.75	
TOTAL		0.00
WECHSLER, B A SUCCESSOR TO MATES TUNE, ET AL	3.10	
SOLD TO SPARKLETTS DRINKING WATER	-3.10	
CORP TOTAL		0.00
WESTERN WATER CO		
SUCCESSOR TO FLETCHER OIL AND REFINING CO	90.00	
SUCCESSOR TO SPARKLETTS DRINKING	152.60	
WATER CORP SOLD TO WESTERN WATER SERVICES CO	-242.60	
TOTAL		0.00
WESTERN WATER SERVICES CO * SUCCESSOR TO WESTERN WATER CO.	242.60	
SOLD TO SOUTHERN CALIFORNIA WATER	-242.60	0.00
COMPANY WESTON INVESTMENT CO	184.00	0.00
SOLD TO TORRANCE SAND AND GRAVEL	-184.00	
CORP TOTAL		0.00
WISEBURN SCHOOL DISTRICT	8.20	8.20
WOODMAN, KATHERINE P (SEE FRED A JUNGQUIST)		
ZEIĞLER, MAXWELL T	0.00	0.00
GRAND TOTAL	64,468.25	64,468.25

WEST COAST BASIN JUDGMENT-1961 SECOND WEST COAST BASIN JUDGMENT CURRENT WATER RIGHT HOLDERS

* WESTERN WTR. SERV.CO. – PARTY WITH 0 RIGHTS FOR THE DURATION OF LONG TERM LEASE AGREEMENT WITH CHEVRON (ENDS JUNE 30, 2013) West Coast Basin

APPENDIX C – GROUNDWATER EXTRACTIONS (in acre-feet)

					PR	DDUCTION -	WEST COAS	T BASIN						
State				2	007					20	008			
	Ow ner													00000
Number	No.	JUL	AUG	SEP	OCT	NOV	DEC	JAN	FEB	MAR	APR	MAY	JUN	TOTAL
A B C	Nursery	lma												
7002	Nursery, l	<u>inc</u>												
03S/13W-29F11S	1	4.76	3.52	1.37	1.75	1.37	0.21	0.27	0.64	2.75	1.99	2.42	3.41	24.46
PARTY TOTALS:		4.76	2.52	4 27	4.75	4 27	0.24	0.27	0.64	2.75	4.00	2.42	2.44	24.46
PARIT IOIALS.		4.76	3.52	1.37	1.75	1.37	0.21	0.27	0.64	2.75	1.99	2.42	3.41	24.46
Allied	l-signal, In	<u>c</u>												
7003														
03S/14W-35M07S	NEW	0.00	0.00	0.00	0.00	0.00	0.00	0.00	0.00	0.00	0.00	0.00	0.00	0.00
PARTY TOTALS:		0.00	0.00	0.00	0.00	0.00	0.00	0.00	0.00	0.00	0.00	0.00	0.00	0.00
7025	tic Richfiel	d Co												
7025														
04S/13W-16J05S	13	59.60	31.29	47.91	32.57	0.00	100.66	133.38	124.32	133.05	105.54	130.68	125.76	1,024.76
04S/13W-16R02S	11	0.00	0.00	0.00	0.00	0.00	0.00	0.00	0.00	0.00	0.00	0.00	0.00	0.00
04S/13W-21H02S	4	0.00	0.00	0.00	0.12	0.00	0.00	0.00	0.00	0.00	0.00	0.00	0.09	0.21
04S/13W-21H05S	7	0.00	0.00	0.00	14.61	0.00	0.00	0.00	0.00	0.00	0.00	0.00	14.63	29.24
04S/13W-21H06S	8	0.00	0.00	0.00	0.00	0.00	0.00	0.00	0.00	0.00	0.00	0.00	0.00	0.00
04S/13W-21H07S	12	0.00	0.00	0.00	0.00	0.00	0.00	0.00	0.00	0.00	0.00	0.00	0.00	0.00
04S/13W-21J02S	10	46.96	51.31	47.97	48.55	46.86	47.55	44.75	40.74	41.99	38.25	39.13	37.44	531.50
04S/13W-22E01S	5	0.00	0.00	0.00	0.00	0.00	0.00	0.00	0.00	0.00	0.00	0.00	0.00	0.00
04S/13W-22F01S	9	36.40	36.03	33.32	29.56	6.25	0.00	0.00	0.01	0.00	0.00	0.00	0.00	141.57
PARTY TOTALS:		142.96	118.63	129.20	125.41	53.11	148.21	178.13	165.07	175.04	143.79	169.81	177.92	1,727.28
Atlan	tic Richfiel	d Co (Oil I	Recov)											
7026		<u></u>	<u>,</u>											
04S/13W-21L01S	3	0.00	0.00	0.00	0.00	0.00	0.00	0.00	0.00	0.00	0.00	0.00	0.00	0.00
04S/13W-21L02S	4	0.00	0.00	0.00	0.00	0.00	0.00	0.00	0.00	0.00	0.00	0.00	0.00	0.00
04S/13W-21P03S	1	0.00	0.00	0.00	0.00	0.00	0.00	0.00	0.00	0.00	0.00	0.00	0.00	0.00
04S/13W-21P04S	2	0.00	0.00	0.00	0.00	0.00	0.00	0.00	0.00	0.00	0.00	0.00	0.00	0.00
04S/13W-21P05S	5	0.00	0.00	0.00	0.00	0.00	0.00	0.00	0.00	0.00	0.00	0.00	0.00	0.00
PARTY TOTALS:		0.00	0.00	0.00	0.00	0.00	0.00	0.00	0.00	0.00	0.00	0.00	0.00	0.00

West Coast Basin

PRODUCTION - WEST COAST BASIN														
State	_			2	007		2008							
Well Number	Ow ner No.	JUL	AUG	SEP	OCT	NOV	DEC	JAN	FEB	MAR	APR	MAY	JUN	TOTAL
Number	NO.	JUL	AUG	JLF	001	NOV	DLC	JAN	I LD	IVIAIX	AFIX	IVIA	JON	IOIAL
	ornia Wate	r Service	<u>Co</u>											
7050														
03S/14W-29H01S	30-01	0.00	0.00	0.77	0.83	8.39	0.60	0.00	0.00	0.43	3.28	0.00	0.00	14.30
03S/14W-29J01S	22-01	0.00	0.00	0.00	0.00	0.00	0.00	0.00	0.00	0.00	0.00	0.00	0.00	0.00
03S/14W-32A02S	8-02	85.97	86.04	82.14	83.71	81.89	24.79	2.09	73.82	94.48	86.19	92.05	91.20	884.37
PARTY TOTALS:		85.97	86.04	82.91	84.54	90.28	25.39	2.09	73.82	94.91	89.47	92.05	91.20	898.67
Ca W	tr Service	Co/Hawth	orne Lease											
7052														
03S/14W-09M01S	13	33.33	4.18	38.96	23.49	9.15	0.13	0.00	0.00	0.00	0.00	0.00	0.80	110.04
03S/14W-09N04S	4	0.00	0.00	0.00	0.00	0.00	0.00	0.00	0.00	0.00	0.00	0.00	0.00	0.00
03S/14W-09N05S	12	0.00	0.00	0.00	0.00	0.00	0.00	0.00	0.00	0.00	0.00	0.00	0.00	0.00
03S/14W-09P01S	8	0.00	0.00	0.00	0.00	0.00	0.00	0.00	0.00	0.00	0.00	0.00	0.00	0.00
PARTY TOTALS:		33.33	4.18	38.96	23.49	9.15	0.13	0.00	0.00	0.00	0.00	0.00	0.80	110.04
	later Servi	ce Co (Dor	ninguez)											
7053														
04S/13W-11P02S	294-01	0.00	0.00	0.00	0.00	0.00	0.00	0.00	0.00	0.00	0.00	0.00	0.00	0.00
04S/13W-15A06S	RCOMP	0.00	0.00	0.00	0.00	0.00	0.00	0.00	0.00	0.00	0.00	0.00	0.00	0.00
04S/13W-15A11S	215-01	92.22	103.36	81.74	92.40	89.11	92.62	80.76	65.22	114.76	110.60	113.23	110.36	1,146.38
04S/13W-15A14S	298-01	129.10	300.17	270.29	288.54	273.95	270.89	195.57	122.96	290.66	287.17	290.34	279.58	2,999.22
04S/13W-15B05S 04S/13W-15F01S	215-02 277-01	0.00 31.04	0.00 34.42	0.00 26.32	0.00 14.60	0.00 39.92	0.00 119.38	0.00 115.06	0.00 113.07	0.00 114.81	0.00 57.72	0.00 127.20	0.00 120.24	0.00 913.78
04S/13W-17D02S	219-01	0.00	0.00	0.00	0.00	0.00	0.00	0.00	0.00	0.00	0.00	0.00	0.00	0.00
04S/13W-17D03S	219-02	0.00	0.00	0.00	0.00	0.00	0.00	0.00	0.00	0.00	0.00	0.00	0.00	0.00
04S/13W-20C01S	279-01	0.00	0.00	0.00	0.00	38.80	0.00	0.00	0.00	0.00	0.00	0.00	0.60	39.40
04S/13W-29E06S	275-01	94.71	101.46	78.79	89.47	85.61	85.15	84.58	80.63	80.83	98.00	128.31	124.04	1,131.58
PARTY TOTALS:		347.07	539.41	457.14	485.01	527.39	568.04	475.97	381.88	601.06	553.49	659.08	634.82	6,230.36
<u>Ca W</u>	tr Serv Co	(Brewer	Desalter)											
7054														
04S/14W-09A02S	232-03	37.73	126.25	111.85	128.60	109.20	90.91	2.48	5.59	1.60	1.48	0.00	2.05	617.74
PARTY TOTALS:		37.73	126.25	111.85	128.60	109.20	90.91	2.48	5.59	1.60	1.48	0.00	2.05	617.74

					PR	ODUCTION -	WEST COAS	T BASIN						
State	_			2	007					20	008			
Well	Ow ner		4110			NOV	DEO	10.51	EED					TOTAL
Number	No.	JUL	AUG	SEP	OCT	NOV	DEC	JAN	FEB	MAR	APR	MAY	JUN	TOTAL
	andler Palos	Verdes S	Sand/Grav Co	<u> </u>										
7080														
04S/14W-35E06S	SIDEB	46.24	43.00	32.87	19.41	15.05	6.41	3.99	5.41	26.35	32.33	46.48	42.74	320.28
04S/14W-35E00S	PLANT	0.00	0.00	0.00	0.00	0.00	0.00	0.00	0.00	0.00	0.00	0.00	0.00	0.00
040/1477-331-020	LAN	0.00	0.00	0.00	0.00	0.00	0.00	0.00	0.00	0.00	0.00	0.00	0.00	0.00
PARTY TOTALS:		46.24	43.00	32.87	19.41	15.05	6.41	3.99	5.41	26.35	32.33	46.48	42.74	320.28
Cor	nocophillips	Company	Ł											
7093														
04S/13W-21R01S	WI002	0.00	0.00	0.00	0.00	0.00	0.00	0.00	0.00	0.00	0.00	0.00	0.00	0.00
04S/13W-21R10S	WI004	61.91	59.81	56.22	56.56	53.83	53.84	52.46	46.67	49.13	22.01	9.34	50.43	572.21
04S/13W-31N03S	LA005	0.00	0.00	0.00	0.00	0.00	0.00	0.00	0.00	0.00	0.00	0.00	0.00	0.00
04S/13W-31N04S	LA006	168.60	169.06	156.95	153.21	120.86	41.60	0.00	0.00	0.00	95.92	125.48	119.07	1,150.75
PARTY TOTALS:		230.51	228.87	213.17	209.77	174.69	95.44	52.46	46.67	49.13	117.93	134.82	169.50	1,722.96
	moto, SR +	ST + JK												
7201														
03S/13W-30A10S	1	0.94	0.83	0.99	0.90	0.61	0.34	0.20	0.27	0.17	0.95	0.35	0.00	6.55
PARTY TOTALS:		0.94	0.83	0.99	0.90	0.61	0.34	0.20	0.27	0.17	0.95	0.35	0.00	6.55
Gol	den State W	ater Com	pany											
7226														
	TDUD (
03S/14W-02Q01S	TRUR4	0.00	0.00	0.00	0.00	0.00	0.00	0.00	0.00	0.00	0.00	0.00	0.00	0.00
03S/14W-03K01S	YU001	0.00	0.00	0.00	0.00	0.00	0.00	0.00	0.00	0.00	0.00	0.00	0.00	0.00
03S/14W-03K02S	YU002	0.00	0.00	0.00	0.00	0.00	0.00	0.00	0.00	0.00	0.00	0.00	0.00	0.00
03S/14W-03K04S	YU005	17.95	25.24	53.79	53.39	53.93	79.98	86.59	87.98	98.82	103.16	100.57	100.51	861.91
03S/14W-03L02S	YU004	97.78	96.09	91.20	101.98	101.40	103.32	101.17	92.85	103.60	100.47	101.34	100.04	1,191.24
03S/14W-13B02S	BA003	0.00	0.00	0.00	0.00	0.00	0.00	0.00	0.00	0.00	0.00	0.00	0.00	0.00
03S/14W-13B03S	BA004	120.85	117.66	108.45	115.32	3.40	20.24	0.00	0.00	38.26	73.55	76.87	73.00	747.60
03S/14W-13B04S	BA005	0.00	95.71	102.80	108.07	109.00	107.56	109.10	102.79	113.17	109.27	106.85	107.92	1,172.24
03S/14W-13J09S	S0005	112.48	111.74	75.57	0.00	0.00	0.00	0.00	0.00	0.00	0.00	0.00	0.00	299.79
03S/14W-13J10S	S0006	134.72	131.17	129.50	139.79	136.18	139.10	136.54	126.64	129.42	135.27	137.22	131.21	1,606.76
03S/14W-14A01S	ELSE1	0.00	0.00	0.00	0.00	0.00	0.00	0.00	0.00	0.00	0.00	0.00	0.00	0.00
03S/14W-14D02S	129-02	141.12	140.03	134.75	140.06	132.36	146.80	146.12	136.14	144.93	139.36	144.91	142.50	1,689.08
03S/14W-15B03S	GOLDM DOTY1	133.73	133.02	127.50	126.51	124.78	88.00	37.85 76.16	121.87	126.56	130.39	133.68	127.04	1,410.93
03S/14W-15P01S 03S/14W-15P02S	DOTY1	81.50 0.00	78.69 0.00	63.29 0.00	74.78 0.00	69.54 0.00	73.63 0.00	76.16 0.00	67.81 0.00	76.98 0.00	53.54 48.58	92.35 136.36	86.60 131.18	894.87
	CH001	0.00	0.00	0.00	0.00	0.00	0.00	0.00	0.00	0.00	48.58 0.00	0.00	0.00	316.12 0.00
03S/14W-21M01S 03S/14W-22K01S	CERISE	0.00	0.00	0.00	0.00	0.00	0.00	0.00	0.00	0.00	0.00	0.00	0.00	0.00
03S/14W-22K01S 03S/14W-22L01S	CD001	57.99	57.17	55.13	56.49	54.58	54.81	57.40	54.40	59.03	53.20	53.81	53.24	667.25
03S/14W-22Q01S	0015B	0.00	0.00	0.00	0.00	0.00	0.00	0.00	0.00	0.00	0.00	0.00	0.00	0.00
03S/14W-25P04S	DA001	66.87	66.40	63.89	63.96	61.09	66.54	66.89	59.86	66.93	64.17	67.44	66.27	780.31
333, 177 201 040	2/1001	55.07	55.46	55.55	55.55	000	00.04	55.55	00.00	33.00	J	J	33.E1	. 00.01
PARTY TOTALS:		964.99	1,052.92	1,005.87	980.35	846.26	879.98	817.82	850.34	957.70	1,010.96	1,151.40	1,119.51	11,638.10

West Coast Basin

PRODUCTION - WEST COAST BASIN													_		
	State			2007							20	800			
000000	Well Number	Ow ner No.	JUL	AUG	SEP	OCT	NOV	DEC	JAN	FEB	MAR	APR	MAY	JUN	TOTAL
	Hill	side Memoi	rial Park												
7270															
0:	2S/14W-19K04S	3	12.29	11.57	12.04	8.73	4.67	1.87	2.26	2.41	4.04	5.73	12.12	12.88	90.61
P	ARTY TOTALS:		12.29	11.57	12.04	8.73	4.67	1.87	2.26	2.41	4.04	5.73	12.12	12.88	90.61
'				11.57	12.04	0.73	4.07	1.07	2.20	2.41	4.04	3.73	12.12	12.00	30.01
7310		lewood, Cit	y of												
7310															
	3S/14W-03D03S	6		246.05	245.76	72.47	16.31	238.84	243.51	179.30	253.88	221.74	151.24	0.00	2,131.66
	3S/14W-10F02S	4		112.60	99.89	90.06	86.29	73.47	81.65	90.91	98.32	71.33	64.20	0.00	986.16
	3S/14W-10G03S	1	116.79	98.01	73.82	50.42	0.01	83.89	40.92	46.79	0.08	24.85	0.10	0.00	535.68
0:	3S/14W-10G04S	2	0.00	2.92	0.00	0.68	0.01	0.00	0.16	0.02	0.00	61.48	32.23	0.00	97.50
P.	PARTY TOTALS:		496.79	459.58	419.47	213.63	102.62	396.20	366.24	317.02	352.28	379.40	247.77	0.00	3,751.00
		lewood Par	k Cemeter	<u>'y</u>											
7312															
0:	2S/14W-27M01S	IP17	0.00	0.00	0.00	0.00	0.00	0.00	0.00	0.00	0.00	0.00	0.00	0.00	0.00
0:	2S/14W-27N02S	21	0.00	0.00	0.00	0.00	0.00	0.00	0.00	0.00	0.00	0.00	0.00	0.00	0.00
0:	2S/14W-27N03S	22	0.00	0.00	0.00	0.00	0.00	0.00	0.00	0.00	0.00	0.00	0.00	0.00	0.00
P.	PARTY TOTALS:		0.00	0.00	0.00	0.00	0.00	0.00	0.00	0.00	0.00	0.00	0.00	0.00	0.00
	Lo	s Angeles, C	City of												
7410															
0-	4S/13W-30G01S	0310C	0.00	0.00	0.00	0.00	0.00	0.00	0.00	0.00	0.00	0.00	0.00	0.00	0.00
	4S/13W-30G03S	0320E	0.00	0.00	0.00	0.00	0.00	0.00	0.00	0.00	0.00	0.00	0.00	0.00	0.00
0-	4S/13W-30K01S	0320C	0.00	0.00	0.00	0.00	0.00	0.00	0.00	0.00	0.00	0.00	0.00	0.00	0.00
0-	4S/13W-31E01S	MP001	0.00	0.00	0.00	0.00	0.00	0.00	0.00	0.00	0.00	0.00	0.00	0.00	0.00
P.	PARTY TOTALS:		0.00	0.00	0.00	0.00	0.00	0.00	0.00	0.00	0.00	0.00	0.00	0.00	0.00
	Lo	s Angeles C	ounty Parl	(C 9 Doo											
7435		a Allyeles C	ounty Fdf I	13 01 NEC.											
0:	3S/14W-11J02S	1397C	0.00	0.00	0.00	0.00	0.00	0.00	0.00	0.00	0.00	0.00	0.00	0.00	0.00
0:	3S/14W-27C01S	761	0.00	0.00	23.31	16.15	18.85	4.80	2.66	2.28	19.98	27.55	34.69	39.10	189.37
P	PARTY TOTALS:		0.00	0.00	23.31	16.15	18.85	4.80	2.66	2.28	19.98	27.55	34.69	39.10	189.37

					PR	ODUCTION -	WEST COAS	ST BASIN						
State				2	007				2008					
Well	Ow ner													
Number	No.	JUL	AUG	SEP	OCT	NOV	DEC	JAN	FEB	MAR	APR	MAY	JUN	TOTAL
Los	Angeles Co	ounty San	itn Dist 2											
7440	Aligolos o	ounty oun	itii Dist L											
04S/13W-30C01S	819	14.59	13.71	12.91	14.08	14.43	15.21	14.49	13.93	16.34	15.39	15.93	15.44	176.45
PARTY TOTALS:		14.59	13.71	12.91	14.08	14.43	15.21	14.49	13.93	16.34	15.39	15.93	15.44	176.45
Lom	ita, City of	Water Sys	stem_											
7450														
04S/14W-35E07S	5	0.00	0.00	0.00	0.00	0.00	0.00	0.00	0.00	0.00	0.00	0.00	0.00	0.00
PARTY TOTALS:		0.00	0.00	0.00	0.00	0.00	0.00	0.00	0.00	0.00	0.00	0.00	0.00	0.00
<u>Manl</u>	hattan Bead	ch, City of												
7490														
03S/14W-29C03S	15	38.70	28.88	66.11	92.61	38.76	40.31	1.53	0.00	95.42	89.78	73.34	82.78	648.22
03S/14W-29D05S	11A	75.57	172.63	0.02	0.00	0.00	0.00	0.13	0.19	22.28	50.79	8.42	5.41	335.44
PARTY TOTALS:		114.27	201.51	66.13	92.61	38.76	40.31	1.66	0.19	117.70	140.57	81.76	88.19	983.66
	il Oil Corp													
7510														
	EW-6	2.71	2.36	0.00	0.00	0.00	15.27	16.87	15.29	16.13	15.97	0.00	0.00	84.60
04S/14W-02F01S	EW-5	18.98	19.80	17.55	19.70	17.92	15.27	16.87	15.29	16.14	15.97	1.93	1.47	176.89
04S/14W-02L01S	EW-2	23.31	22.10	20.68	19.70	17.92	15.27	16.87	15.30	16.14	15.98	28.18	14.53	225.98
04S/14W-02L02S	EW-3	8.40	14.60	16.08	19.70	17.92	15.27	16.87	15.29	16.14	15.98	24.42	11.52	192.19
04S/14W-02L03S	EW-4	14.97	15.56	16.70	19.70	17.92	15.27	16.87	15.29	16.14	15.97	17.45	5.79	187.63
04S/14W-02M04S	EW-1	20.23	22.78	23.89	19.70	17.92	15.27	16.87	15.30	16.14	15.98	22.26	4.46	210.80
04S/14W-03L07S	T0007	0.00	0.00	0.00	0.00	0.00	0.00	0.00	0.00	0.00	0.00	0.00	0.00	0.00
04S/14W-03M01S	T0006	0.00	0.00	0.00	0.00	0.00	0.00	0.00	0.00	0.00	0.00	0.00	0.00	0.00
09S/09W-99R99S	72D-19	0.00	0.00	0.00	0.00	0.00	0.00	0.00	0.00	0.00	0.00	0.00	0.00	0.00
PARTY TOTALS:		88.60	97.20	94.90	98.50	89.60	91.62	101.22	91.76	96.83	95.85	94.24	37.77	1,078.09

West Coast Basin

PRODUCTION - WEST COAST BASIN														
State				2	007					20	800			
Well	Ow ner													
Number	No.	JUL	AUG	SEP	OCT	NOV	DEC	JAN	FEB	MAR	APR	MAY	JUN	TOTAL
	bil Oil Corp (Oil Recov	ery)											
7511														
0.40/4.404.005040	D. 4. 5	4.04	4.40	0.00	0.04	0.50	0.05	0.07	0.05	0.00	0.40	0.07	0.40	04.00
04S/14W-02F01S 04S/14W-02L01S	EW-5 EW-2	4.64 5.70	4.16 4.64	2.08 2.45	3.94 3.94	3.58 3.58	3.05 3.06	3.37 3.38	3.05 3.06	3.23 3.23	3.19 3.20	0.27 4.02	0.12 1.11	34.68 41.37
04S/14W-02L01S	EW-2	2.05	3.07	2.45 1.92	3.94 3.94	3.56 3.58	3.05	3.36 3.37	3.06	3.23 3.23	3.20	3.49	0.88	34.84
04S/14W-02L02S	EW-4	3.66	3.07	1.92	3.94 3.94	3.56 3.58	3.05	3.37 3.37	3.06	3.23 3.23	3.20 3.19	3.49 2.49	0.66	35.26
04S/14W-02L03S	RW-1	0.00	0.00	0.00	0.00	0.00	0.00	0.00	0.00	0.00	0.00	0.00	0.00	0.00
04S/14W-02M02S	RW-1	0.00	0.00	0.00	0.00	0.00	0.00	0.00	0.00	0.00	0.00	0.00	0.00	0.00
	RW-2 RW-3		0.00		0.00			0.00		0.00	0.00		0.00	
04S/14W-02M03S	EW-1	0.00		0.00		0.00	0.00		0.00			0.00 3.18		0.00 39.54
04S/14W-02M04S		4.95	4.78	2.83	3.94	3.58	3.06	3.38	3.07	3.23 3.22	3.20 3.19		0.34	
	EW-6	0.66	0.50	0.00	0.00	0.02	3.05	3.37	3.05	3.22	3.19	0.00	0.00	17.06
PARTY TOTALS:		21.66	20.42	11.26	19.70	17.92	18.32	20.24	18.35	19.37	19.17	13.45	2.89	202.75
Му	ron Z. Chlavi	in and Net	tie Desser											
7533														
04S/13W-15Q01S	878H	0.19	0.11	0.21	0.07	0.17	0.00	0.01	0.00	0.00	0.18	0.09	0.29	1.32
PARTY TOTALS:		0.19	0.11	0.21	0.07	0.17	0.00	0.01	0.00	0.00	0.18	0.09	0.29	1.32
	cific Crest Ce	emetery (<u>Co</u>											
7580														
03S/14W-33E01S	743	9.89	9.03	5.45	5.36	2.42	2.05	2.11	3.13	7.41	6.87	8.25	11.29	73.26
PARTY TOTALS:		9.89	9.03	5.45	5.36	2.42	2.05	2.11	3.13	7.41	6.87	8.25	11.29	73.26
	odia, Inc													
7623														
04S/13W-10C02S	D001A	5.96	0.01	0.00	0.00	0.00	0.06	7.21	18.45	13.95	30.64	32.48	30.50	139.26
PARTY TOTALS:		5.96	0.01	0.00	0.00	0.00	0.06	7.21	18.45	13.95	30.64	32.48	30.50	139.26

PRODUCTION - WEST COAST BASIN														
State	2001							2008						
Well	Ow ner													
Number	No.	JUL	AUG	SEP	OCT	NOV	DEC	JAN	FEB	MAR	APR	MAY	JUN	TOTAL
Ron	nan Catholic	· Archhish	on of I A											
7659	Roman Catholic Archbishop of L A													
02S/14W-18J01S	AA	2.64	31.12	31.17	11.52	0.00	2.38	0.01	4.75	20.01	29.31	37.74	40.05	210.70
02S/14W-18Q01S	HOLYX	0.62	0.48	0.04	0.24	0.19	0.05	0.01	0.02	0.31	0.37	0.03	0.15	2.51
02S/14W-18Q02S	HOLY1	23.85	10.92	0.01	5.77	15.88	1.60	0.15	2.68	1.18	3.83	1.94	2.39	70.20
PARTY TOTALS:		27.11	42.52	31.22	17.53	16.07	4.03	0.17	7.45	21.50	33.51	39.71	42.59	283.41
Sou	thern Califo	rnia Edica	on Co											
7720	unern Camic	illia Euist	on co											
1120														
03S/14W-34B02S	FRESA	0.00	0.00	0.00	0.00	0.00	0.00	0.00	0.00	0.00	0.00	0.00	0.00	0.00
03S/14W-34N04S	SCECO	4.81	3.24	0.90	3.17	1.28	1.22	0.78	1.57	3.17	4.59	2.15	5.50	32.38
04S/13W-14A07S	MORR1	0.00	0.00	0.00	0.00	0.00	0.00	0.00	0.00	0.00	0.00	0.00	0.00	0.00
04S/13W-27A02S	HANSN	0.00	0.00	0.00	0.00	0.00	0.00	0.00	0.00	0.00	0.00	0.00	0.00	0.00
PARTY TOTALS:		4.81	3.24	0.90	3.17	1.28	1.22	0.78	1.57	3.17	4.59	2.15	5.50	32.38
т	ara Dafinin	a and Mar	katina Ca											
7807	oro Refinin	g and Mar	keting Co											
7007														
04S/13W-09D01S	DR-7	0.05	0.05	0.08	0.07	0.07	0.01	0.08	0.08	0.05	0.10	0.11	0.07	0.82
04S/13W-09P01S	DR-18	0.05	0.05	0.08	0.07	0.07	0.01	0.08	0.08	0.05	0.10	0.11	0.07	0.82
04S/13W-10E05S	R-122	3.26	3.97	3.90	4.17	3.70	3.81	3.90	3.86	3.50	3.27	3.33	4.98	45.65
04S/13W-10E06S	R-123	3.26	3.97	3.90	4.17	3.70	3.81	3.90	3.86	3.50	3.27	3.33	4.98	45.65
04S/13W-10E07S	DD-3	3.26	3.97	3.90	4.17	3.70	3.81	3.90	3.86	3.50	3.27	3.33	0.07	40.74
04S/13W-22F02S	HA001	0.00	0.00	0.00	0.00	0.00	0.00	0.00	0.00	0.00	0.00	0.00	0.00	0.00
04S/13W-22F07S	SRP12	0.00	0.00	4.14	0.00	36.49	36.88	35.26	37.02	37.86	37.11	40.37	40.44	305.57
04S/13W-27M05S	SHE09	0.00	0.00	0.00	0.00	0.00	0.00	0.00	0.00	0.00	0.00	0.00	0.00	0.00
04S/13W-27N06S	SHE12	158.38	174.49	170.53	169.92	229.21	283.32	291.82	213.50	220.83	188.19	148.14	147.48	2,395.81
04S/13W-34F07S	SHE11	215.46	219.57	197.24	216.08	205.89	206.61	214.24	195.02	210.59	202.72	203.42	195.79	2,482.63
PARTY TOTALS:		383.72	406.07	383.77	398.65	482.83	538.26	553.18	457.28	479.88	438.03	402.14	393.88	5,317.69

						PR	ODUCTION -	WEST COAS	T BASIN						
	State				2	007					20	008			
	Well	Ow ner													
	Number	No.	JUL	AUG	SEP	OCT	NOV	DEC	JAN	FEB	MAR	APR	MAY	JUN	TOTAL
	Torrance, City of														
78		runoc, only	<u>v1</u>												
	03S/14W-34C02S	6	138.83	125.13	120.94	132.73	126.49	124.47	123.47	116.71	125.86	119.75	118.17	114.28	1,486.83
	04S/14W-09A01S	MAD-2	222.76	178.60	101.83	1.09	1.20	2.35	61.29	216.67	168.68	183.19	199.87	218.79	1,556.32
	04S/14W-14K01S	7	0.00	0.00	0.00	0.00	0.00	0.00	0.00	0.00	0.00	0.00	0.00	0.00	0.00
	04S/14W-16E02S	SEPULV#2	0.00	0.00	0.00	0.00	0.00	0.00	0.00	0.00	0.00	0.00	0.00	0.00	0.00
	PARTY TOTALS:		361.59	303.73	222.77	133.82	127.69	126.82	184.76	333.38	294.54	302.94	318.04	333.07	3,043.15
	<u>Vu</u>	kelich, Mike	Jr.												
79 ⁻	13														
	04S/13W-19J06S	829M	4.13	3.78	3.58	3.70	2.43	1.53	0.17	3.50	6.13	5.77	6.01	4.11	44.84
	PARTY TOTALS:		4.13	3.78	3.58	3.70	2.43	1.53	0.17	3.50	6.13	5.77	6.01	4.11	44.84
			3440.1	3,776.13	3,362.25	3,084.93	2,746.85	3,057.36	2,790.57	2,800.39	3,361.83	3,458.58	3,565.24	3,259.45	38,703.68

PRODUCTION - WEST COAST BASIN - SMALL PRODUCERS														
State Well	State 2007 Well Owner							2008						
Number	No.	JUL	AUG	SEP	OCT	NOV	DEC	JAN	FEB	MAR	APR	MAY	JUN	TOTAL
Carson Auto, Inc 7058														
04S/13W-15K05S	5 1	0.00	0.00	0.00	0.00	0.00	0.00	0.00	0.00	0.00	0.00	0.00	0.00	0.00
PARTY TOTALS:		0.00	0.00	0.00	0.00	0.00	0.00	0.00	0.00	0.00	0.00	0.00	0.00	0.00

APPENDIX D. CHANGE IN WELL STATUS

Party	Recordation Number	State Well No.	Owner Designation
New Wells ConocoPhillips Company (Completed in November 2007)	1910033	04S13W21J003S	5
Destroyed Wells Inglewood Park Cemetery (Destroyed in August 2006 but received in 2008)	1909835 1909886	02S14W27N002S 02S14W27N003S	21 22

